



Pesquisa Agropecuária Tropical

ISSN: 1517-6398

ISSN: 1983-4063

Universidade Federal De Goiás (UFG)

Signor, Diana; Medeiros, Thaiany Araújo Ferreira; Moraes, Salete Alves de; Corrêa, Luiz Cláudio; Tomazi, Michely; Moura, Magna Soelma Beserra de; Deon, Magnus
Soil greenhouse gases emissions in a goat production system in the Brazilian semiarid region
Pesquisa Agropecuária Tropical, vol. 52, e72371, 2022
Universidade Federal De Goiás (UFG)

DOI: <https://doi.org/10.1590/1983-40632022v5272371>

Available in: <https://www.redalyc.org/articulo.oa?id=253070366031>

- How to cite
- Complete issue
- More information about this article
- Journal's webpage in redalyc.org

UFGV
redalyc.org

Scientific Information System Redalyc

Network of Scientific Journals from Latin America and the Caribbean, Spain and Portugal

Project academic non-profit, developed under the open access initiative

Soil greenhouse gases emissions in a goat production system in the Brazilian semiarid region¹

Diana Signor², Thaiany Araújo Ferreira Medeiros³, Salete Alves de Moraes²,
Luiz Cláudio Corrêa², Michely Tomazi⁴, Magna Soelma Beserra de Moura², Magnus Deon²

ABSTRACT

In the climate change scenario, studying greenhouse gases (GHG) emissions and measures of mitigation in the Caatinga biome are strategic and may provide a basis for mitigation plans. This study aimed to evaluate the soil CO₂, CH₄ and N₂O fluxes, as well as determining an annual baseline for GHG emissions, in a reference site of silvopastoral production system in the Brazilian semiarid region, in order to provide subsidies for future studies on GHG emissions mitigation. The GHG fluxes were monitored over one year, in a buffel grass pasture and in grazed and native Caatinga areas, which are components of a long-term silvopastoral system. The CO₂ fluxes ranged from -19.98 to 179.12 mg m⁻² h⁻¹ of CO₂-C, CH₄ fluxes from -76.21 to 113.87 µg m⁻² h⁻¹ of CH₄-C, N₂O fluxes from -1,043.12 to 471.37 µg m⁻² h⁻¹ of N₂O-N and the soil moisture was the main factor limiting the GHG fluxes. The total emissions converted to CO₂-equivalent in the anthropized areas were lower than in the native area (65 % for the buffel grass pasture and 741 % for the grazed Caatinga). Therefore, it is possible to affirm that the GHG soil emissions from grazed areas in the Caatinga biome are not as high as in the native Caatinga, what is an important indication of the environmental sustainability of the evaluated silvopastoral system.

KEYWORDS: *Cenchrus ciliaris* L., carbon dioxide, nitrous oxide, methane, silvopastoral system.

RESUMO

Emissões de gases do efeito estufa do solo em sistema de produção de caprinos no semiárido brasileiro

No cenário das mudanças climáticas, o estudo das emissões de gases do efeito estufa (GEE) e de medidas de mitigação na Caatinga são estratégicos e podem fornecer a base para planos de mitigação. Objetivou-se avaliar os fluxos de CO₂, CH₄ e N₂O do solo, bem como determinar uma linha de base anual para as emissões de GEE, em um sistema de produção silvipastoril de referência no semiárido brasileiro, a fim de fornecer subsídios para estudos futuros de mitigação das emissões de GEE. Os fluxos de GEE foram monitorados durante um ano, em pastagem de capim buffel e em área de Caatinga pastejada e nativa, as quais são componentes de um sistema silvipastoril de longa duração. Os fluxos de CO₂ variaram de -19,98 a 179,12 mg m⁻² h⁻¹ de C-CO₂, os de CH₄ de -76,21 a 113,87 µg m⁻² h⁻¹ de C-CH₄, os de N₂O de -1.043,12 a 471,37 µg m⁻² h⁻¹ de N-N₂O e a umidade do solo foi o principal fator limitante para os fluxos de GEE. As emissões totais convertidas para CO₂-equivalente nas áreas antropizadas foram menores que na área de vegetação nativa (65 % para o capim buffel e 741 % para a Caatinga pastejada). Portanto, pode-se afirmar que as emissões de GEE nas áreas pastejadas no bioma Caatinga não são tão altas quanto na Caatinga nativa, o que é um importante indicador da sustentabilidade ambiental do sistema silvipastoril avaliado.

PALAVRAS-CHAVE: *Cenchrus ciliaris* L., dióxido de carbono, óxido nitroso, metano, sistema silvipastoril.

INTRODUCTION

The Brazilian Northeast region comprises the most populated semiarid area in the world (Assad et al. 2013) and is characterized by a semiarid climate, with a negative water balance. The native vegetation of this region is Caatinga, the largest continuous nucleus of

the seasonally dry tropical forest and woodland biome in South America (Fernandes et al. 2020). Caatinga presents a high floristic diversity, with 3,347 species and 962 genera, of which 526 species and 29 genera are endemic (Fernandes et al. 2020). Historically, the Caatinga vegetation is used as an energy source, both in the form of firewood and charcoal, and as animal

¹ Received: Mar. 30, 2022. Accepted: Aug. 01, 2022. Published: Aug. 30, 2022. DOI: 10.1590/1983-40632022v5272371.

² Empresa Brasileira de Pesquisa Agropecuária (Embrapa Semiárido), Petrolina, PE, Brasil. E-mail/ORCID: diana.signor@embrapa.br/0000-0003-1627-3890; salete.moraes@embrapa.br/0000-0002-8329-0933; claudio.correa@embrapa.br/0000-0001-9877-6437; magna.moura@embrapa.br/0000-0002-2844-1399; magnus.deon@embrapa.br/0000-0001-5644-4477.

³ Universidade Federal do Vale do São Francisco, Petrolina, PE, Brasil.
E-mail/ORCID: thaianyaraujo@hotmail.com/0000-0002-8691-3147.

⁴ Empresa Brasileira de Pesquisa Agropecuária (Embrapa Agropecuária Oeste), Dourados, MS, Brasil.
E-mail/ORCID: michely.tomazi@embrapa.br/0000-0002-3618-2403.

feed for goats and sheep, especially during the rainy season. Rainfall seasonality substantially affects water resources, agriculture and livestock farming, even in years in which the total rainfall volume is high (Moura et al. 2019).

As in other semiarid regions of the world, livestock farming, especially of goats and sheep, is the main activity in the rural area of the region, in which there are 7.2 million goat heads, 8.6 million sheep heads and 14.2 million cattle heads, i.e., 8.2, 87.4 and 62.5 % of the national herd, respectively (IBGE 2017). Livestock is based on the grazing of Caatinga native pastures. During the rainy period, the Caatinga phytomass is diverse at all strata, normally decreasing in the drought period, when the animals graze cultivated forage such as buffel grass (*Cenchrus ciliaris* L.) (Rangel et al. 2020). However, the expansion in agriculture and livestock in the Caatinga biome is frequently associated with land degradation (Silva et al. 2020).

The concentration of the main greenhouse gases (GHG) in the Earth atmosphere are currently on the order of 410 ppm of CO₂, 1,866 ppb of CH₄ and 332 ppb of N₂O (IPCC 2021). The Brazilian national GHG emissions are approximately 1,305 million tons of CO₂-equivalent, and the agriculture and energy sectors are the main responsible for these emissions (34 and 32 %, respectively) (Brasil 2020). In the Brazilian agriculture sector, most emissions come from livestock farming, particularly due to the enteric fermentation of ruminants (56.5 % of the national emissions) and agricultural soils (36 % of the national emissions) (Brasil 2020). In global terms, livestock farming is estimated to contribute with approximately 20 % of the anthropic emissions of GHG (IPCC 2014).

Despite this, few representative studies have been conducted to evaluate the GHG emissions in the Brazilian semiarid and also in the Caatinga biome. Ribeiro et al. (2016) evaluated CO₂, CH₄ and N₂O fluxes from soils in areas of native Caatinga and cultivated pasture (*Brachiaria* spp.), during the dry and rainy seasons of 2013 and 2014, and claimed that the GHG emissions in the Caatinga are lower than in other Brazilian biomes. However, this information needs to be supported by other studies, also considering the diversity existing within the semiarid environment. In addition, in the context of climate change, it is estimated that, in the future, regions around the world will face

an increase in the number of consecutive days of drought (Marengo et al. 2009), what makes the data on agricultural production systems in semiarid regions strategic for the development of measures of coexistence with climate change for other regions. Moreover, realistic and relatively easy-to-adopt farming management practices, such as improved livestock care management and rotational grazing, are important tools to mitigate GHG emissions per product sold in semiarid farms (Nieto et al. 2018).

Thus, this study aimed to evaluate CO₂, CH₄ and N₂O fluxes from soil and determine an annual baseline of soil GHG emissions in a reference site of silvopastoral production system in the Brazilian semiarid region, in order to provide subsidies for future studies on GHG emissions mitigation.

MATERIAL AND METHODS

The study was conducted at the Caatinga experimental field of the Embrapa Semiárido, in Petrolina, Pernambuco state, Brazil (09°03'S, 40°19'W and altitude of 389 m). The system is a silvopastoral reference site in the Caatinga and is called Caatinga-Buffel-Legumes (CBL). This system was developed by the Embrapa Semiárido and is widely disseminated in the semiarid region, with a potential to be used in 62 % of Brazilian semiarid areas (Rangel et al. 2020).

The meat goat production system is conducted in a 155-ha area and is divided into cultivated buffel grass pasture (*C. ciliaris* L.) (35-ha) and grazed Caatinga (120-ha) (Figure 1). The buffel grass is 50+ years old non-fertilized pasture. The grazed Caatinga is composed of native vegetation, rich in forage plants, divided into four paddocks of approximately 30 ha each, which are used under rotational grazing. In the experimental field, there is also a 160-ha area of never grazed, preserved Caatinga, which was evaluated as a reference site. In this silvopastoral system, during the dry season, the animals receive roughage and concentrate supplementation and graze on the buffel grass pasture. During the rainy season, they graze in the Caatinga area. Mineral supplementation occurs both in the rainy and dry seasons. A comprehensive list of Caatinga species is provided by Fernandes et al. (2020). This biome is characterized by negative water balance, rainfalls lower than 800 mm concentrated from December to April, average insolation of 2,800 h year⁻¹, average

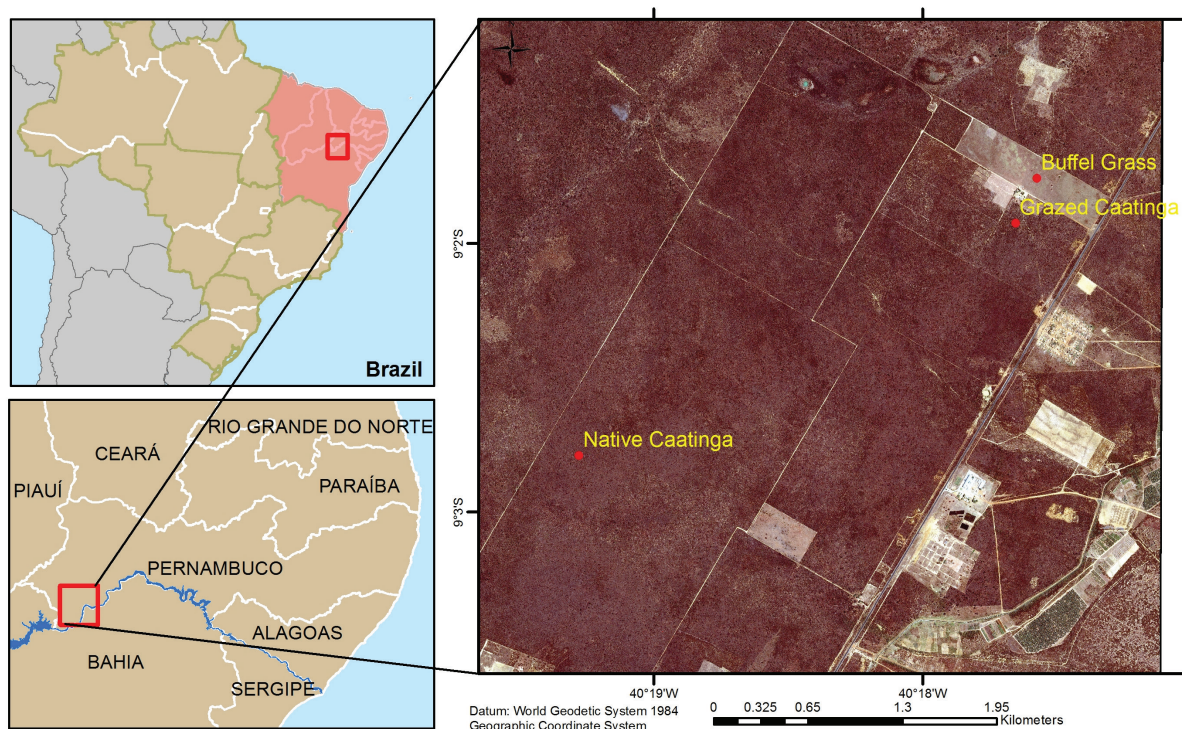


Figure 1. Experimental sites with native Caatinga, grazed Caatinga and buffel grass pasture (Petrolina, Pernambuco state, Brazil).

annual temperatures between 23 and 27 °C, relative air humidity of approximately 50 % and evaporation rate of approximately 2,000 mm year⁻¹ (Moura et al. 2019).

The soil in the experimental field is Argissolo Vermelho-Amarelo (Santos et al. 2018) or Ultisol (USDA 2014). For the buffel grass pasture, the soil chemical and physical attributes are presented in Table 1.

The average temperature and rainfall in Petrolina (1981-2010) are 26.9 °C and 482.6 mm, respectively, with rainfall concentrating from November to April (Brasil 2018). The region's climate is BShw', according to the Köppen classification, which characterizes a hot semiarid region. Climatic conditions during the experimental period are shown in Figure 2.

Table 1. Soil attributes in native Caatinga, grazed Caatinga and buffel grass, in a Ultisol in the Brazilian semiarid.

Soil attribute	Buffel grass pasture	Grazed Caatinga	Native Caatinga
pH	5.30	5.00	6.00
Electrical conductivity (mS cm ⁻¹)	0.52	1.08	0.20
Organic matter (g kg ⁻¹)	8.48	5.70	14.30
Available P (mg dm ⁻³)	1.22	14.10	3.72
K ⁺ (cmol _c dm ⁻³)	0.27	0.20	0.20
Na ⁺ (cmol _c dm ⁻³)	0.06	0.10	0.00
Ca ⁺⁺ (cmol _c dm ⁻³)	2.50	3.00	1.00
Mg ⁺⁺ (cmol _c dm ⁻³)	0.50	1.00	1.00
Al ⁺⁺⁺ (cmol _c dm ⁻³)	0.05	0.10	0.00
H + Al (cmol _c dm ⁻³)	1.70	2.20	2.60
Sum of bases (cmol _c dm ⁻³)	3.30	4.00	2.00
Cation exchange capacity (cmol _c dm ⁻³)	5.00	6.20	4.60
Sand (g kg ⁻¹)	789.40	649.50	679.10
Silt (g kg ⁻¹)	111.60	205.90	242.80
Clay (g kg ⁻¹)	99.00	144.60	78.20

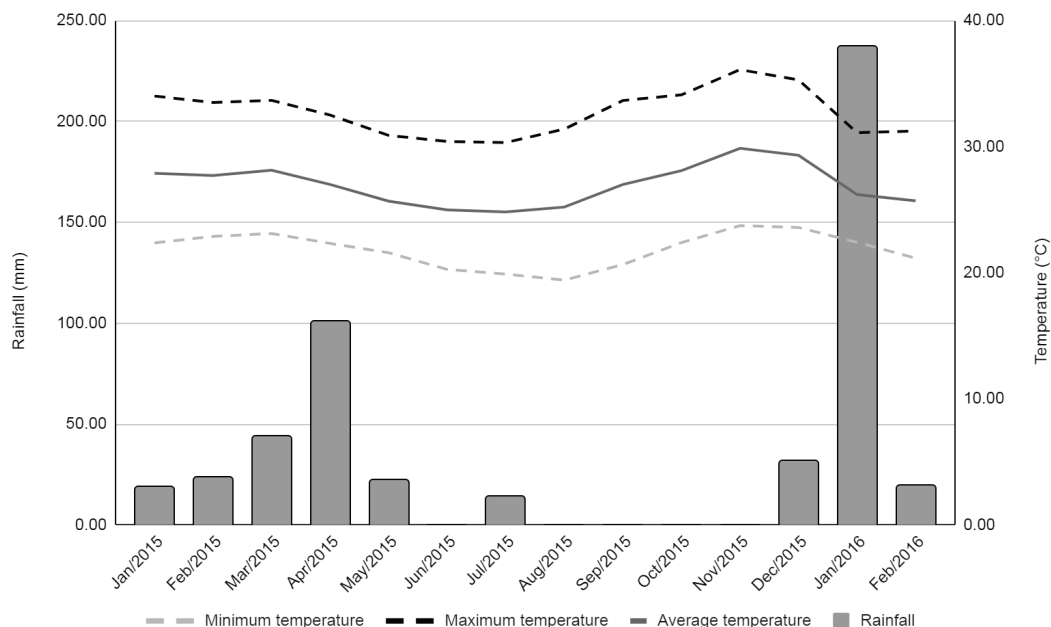


Figure 2. Monthly rainfall and maximum, average and minimum air temperature at a Caatinga experimental field in Petrolina (Pernambuco state, Brazil), during evaluations between February 2015 and February 2016.

The evaluations of GHG (CO_2 , CH_4 and N_2O) emitted by the soil were conducted from February 2015 to February 2016, in the three areas (buffel grass, grazed Caatinga and native Caatinga). The gases were collected using static chambers, consisting of two parts: a base and a lid (Rochette & Eriksen-Hamel 2008). Rectangular galvanized-steel bases (60 cm long x 40 cm wide) and galvanized-steel lids shaped as a frustum of a rectangular pyramid were used, with a total volume of 74 L, covered by aluminized polyethylene foam insulation (2-mm thick). Each chamber has one hole on its upper end to collect the gas samples and another to attach a digital thermometer. Four bases were installed in each area and maintained at the same site until the end of the evaluation period. At one week before the first gas collection, the bases were installed in the soil, at a depth of 0.05 m, and the lid was fitted onto the base during the collections only.

The GHG samples were collected monthly during the dry season and weekly during the wet season. During the collection, the lid was fitted onto the base and the gas samples were collected at four times: closure of the chamber (time zero) and at 10, 20 and 40 min after the chamber was closed. The samples were collected in 25-mL polypropylene syringes and transferred to glass vials closed with a rubber septum, manually sealed and previously

evacuated (-80 KPa). The gas collections were always carried out in the morning (Alves et al. 2012), and the lids were removed from the bases which were kept open until the next collection.

The samples were sent to the laboratory to determine the concentrations of CO_2 , CH_4 and N_2O by gas chromatography. The equipment used is an Agilent 7890A gas chromatograph, with injection oven working at 60 °C. A FID detector (120 °C) was used to determine the CO_2 and CH_4 concentrations in the gases samples and a μECD detector (300 °C) was used to determine the concentrations of N_2O . The calibration curve was done with four certified standard gases of known concentration (standard 1: 250 ppb N_2O , 0.5 ppm CH_4 , 250 ppm CO_2 ; standard 2: 500 ppb N_2O , 1 ppm CH_4 , 500 ppm CO_2 ; standard 3: 1,000 ppb N_2O , 3 ppm CH_4 , 1,000 ppm CO_2 ; standard 4: 2,000 ppb N_2O , 5 ppm CH_4 , 2,000 ppm CO_2).

For each day of evaluation, the CO_2 , CH_4 and N_2O concentrations in the samples were used to calculate the fluxes of these three gases in each chamber, using the following equation: $F(\mu\text{g N}_2\text{O-N/CO}_2\text{-C/CH}_4\text{-C m}^{-2} \text{ h}^{-1}) = (\Delta C/\Delta t) \cdot (m/V_m) \cdot V/A$, where, $\Delta C/\Delta t$ is the variation rate of the gas inside the chamber at a certain time (ppm h^{-1}); m the molecular mass of each gas (g); V_m the molecular volume of the gas (1 mol occupies 22.4 L under normal conditions of temperature and pressure); V the chamber volume

(L); and A the chamber area (m^2). The molecular volume of the gases was corrected according to the temperature inside the chamber during the sampling, by multiplying 22.4 by $(273 + T/273)$, where T is the average temperature inside the chamber ($^{\circ}\text{C}$) during the sampling. During all collections, the temperature was measured in the soil, in the air inside the chamber and in the air outside the chamber, using digital thermometers.

The GHG fluxes were tabulated onto a spreadsheet. As the studied areas do not constitute an experiment, but an observational study, with four replications within each of the three areas under evaluation, parametric statistics are not an adequate tool for our data analysis. Therefore, the results are presented with their descriptive statistics, with mean and standard error of the mean. The cumulative emissions along the evaluation period were calculated by mathematical integration of daily fluxes (Signor et al. 2013). Cumulative emissions of CH_4 and N_2O along the experimental period were converted to the CO_2 -equivalent unit and summed to CO_2 accumulated emissions to estimate the total emissions of GHG in each of the three areas.

RESULTS AND DISCUSSION

The CO_2 fluxes varied from -19.98 to $179.12 \text{ mg m}^{-2} \text{ h}^{-1}$ of $\text{CO}_2\text{-C}$ and were different (means \pm standard error) among the areas only on January 26, 2016 (Figure 3). In all areas, the highest CO_2 fluxes were observed in January and February, reflecting the increase in soil respiration due to the occurrence of rainfall events in the region (Figure 3).

The CH_4 fluxes varied from -76.21 to $113.87 \mu\text{g m}^{-2} \text{ h}^{-1}$ of $\text{CH}_4\text{-C}$ (Figure 3). Differences between the evaluated areas were observed on April 7 and May 27 (2015) and February 11 (2016). The native Caatinga often showed higher CH_4 fluxes than other areas. The lowest CH_4 fluxes were observed in the grazed Caatinga in February 2016, whereas, in the native Caatinga and buffel grass pasture, the lowest fluxes of this gas occurred in the driest months of the period (Figure 3).

The highest CO_2 fluxes and the lowest CH_4 fluxes associated with the highest rainfall events observed in this study suggest that, in this region, the soil moisture is the main limiting factor for decomposition, in agreement with Sharkhuu et al. (2016). After the rainfall events, since the soil is well-

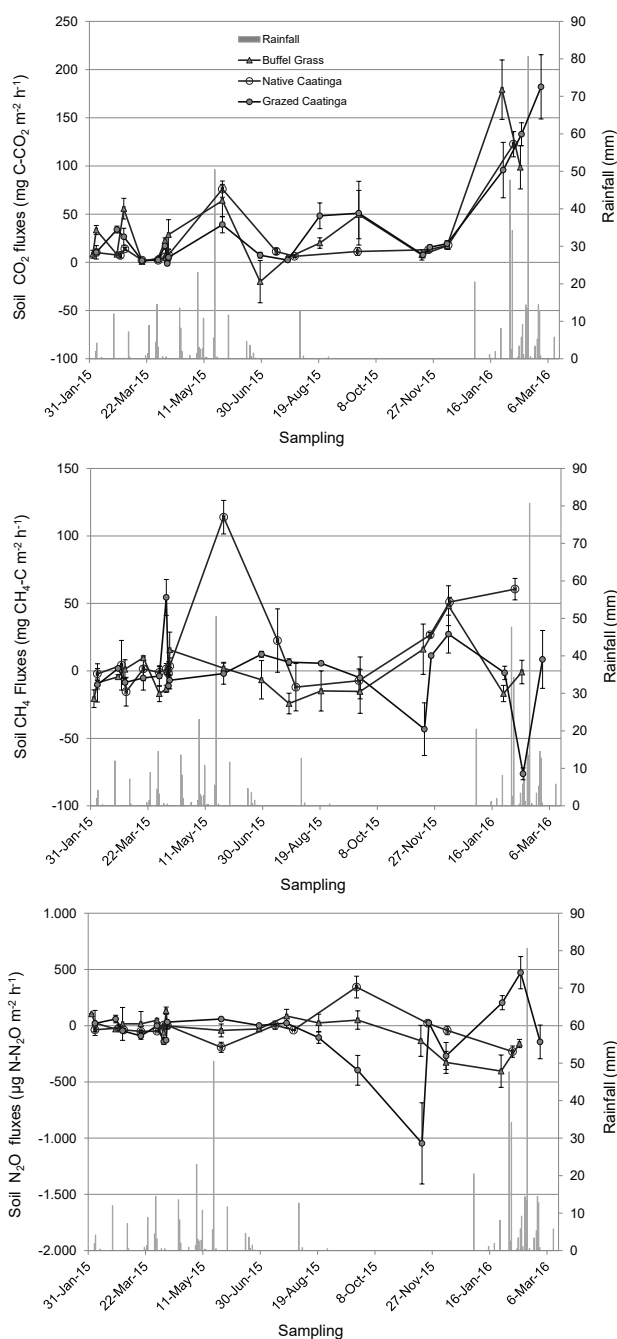


Figure 3. CO_2 , CH_4 and N_2O fluxes (lines) and rainfall events (bars) in native Caatinga, grazed Caatinga and buffel grass in the Brazilian semiarid. For each gas, bars represent the standard error of the means ($n = 4$).

drained, the decomposition of carbon compounds occurs through aerobic pathway with emission mainly of CO_2 . Brito et al. (2015) evaluated soil CO_2 emissions in pastures and also observed higher emissions in the rainy and hot summers, when compared to the dry and cold winters, and those

higher emissions were directly related to variations in the rainfall and soil temperature. According to these authors, during a rainy summer, precipitation events increase the soil moisture, enhancing the root respiration and microbial processes involved in the decay of soil labile organic matter, what favors the CO₂ production and emission.

A similarity for CO₂ fluxes among the studied areas, as well as the highest fluxes in the rainy season, as reported by Brito et al. (2015), were also observed by Ribeiro et al. (2016), when comparing another site of native Caatinga with a brachiaria grazed field. Lima et al. (2020) studied a native Caatinga and a degraded pasture in a Luvisol in the Pernambuco state and also reported a seasonal variation in the soil CO₂ emissions, with higher emissions in the wet season. However, these authors observed higher soil respiration rates in the Caatinga than in degraded pasture, due to the higher soil carbon content and lower soil temperature in the native area. Grazing is frequently associated with increased soil CO₂ emissions, because it stimulates the root development and microbial activity in the rhizosphere, increasing the soil respiration, as observed by Sharkhuu et al. (2016) in the semiarid region of Mongolia. The exclusion of grazing reduces the soil respiration mainly due to the increase of moisture and reduction of soil temperature (Chen et al. 2016).

The CH₄ formation in soils occurs mainly under anaerobic conditions, when organic matter is anaerobically digested by methanogenic microorganisms, and, in the presence of oxygen, it is directly decomposed to CO₂ by methanotrophic microorganisms (Le Mer & Roger 2001). Factors such as soil moisture, soil and air temperatures, besides factors related to the management system and carbon availability in the soil, affect the soil CH₄ production (Wu et al. 2010). Despite the observed CO₂ fluxes were higher than the CH₄ fluxes, some positive CH₄ fluxes from the soil in native Caatinga occurred in the present study (Figure 3). This may, at first, seems strange in a semiarid environment, where the soil remains under aerobic conditions most of the time. In native Caatinga areas, almost all the aboveground biomass material produced by plants during the rainy season is added to the soil as litter, i.e., it is not consumed by animals, as in the grazed Caatinga and buffel grass pasture areas. In both these grazed sites, part of the grazed material returns to the soil as urine or feces, although a significant amount of waste is

deposited outside the grazing area, in the pen where the animals stay in the late afternoon and at night. Thus, the amount of organic material supplied to the soil every year in the native Caatinga is much larger than in those grazed areas. The peak litterfall in the Caatinga happens at the end of the rainy season and beginning of the dry season, and the litter production falls between 1,500 and 3,000 kg ha⁻¹ year⁻¹, on a dry matter basis (Lima et al. 2015, Holanda et al. 2017). These residues are accumulated on the soil surface and are slowly decomposed throughout the dry season, because water is the main limiting factor for this process in this environment, reducing the microbial population and thus the soil organic matter decomposition (Lima et al. 2020). In the next rainy season, plant residues from the litter present in the native Caatinga, mainly composed of leaves (76.5 %, according to Lima et al. 2015), are readily decomposed by soil microorganisms, leading to the formation of many anaerobic sites in the soil. Under anaerobic conditions, carbon may be used as an electron acceptor, leading to the formation of CH₄, what may explain the highest fluxes in the native Caatinga in some periods of the year, once in the grazed Caatinga and buffel grass pasture areas the availability of residues on the soil would be lower precisely because of the material removal by grazing.

Assouma et al. (2017), studying soil GHG emissions in a silvopastoral system in Ferlo, Senegal, also observed the occurrence of positive CH₄ fluxes in grazed native area. The edaphoclimatic characteristics and rainfall distribution in the region of Ferlo are similar to those observed in the present study. In that study, the CH₄ fluxes in the grazed native area were equivalent to 0.45 ± 0.3 mg m⁻² day⁻¹ of CH₄-C, and the average flux of this gas in all areas comprising the silvopastoral system was 3.56 µg m⁻² h⁻¹ of CH₄-C. Converting to the same unit, the fluxes observed in the present study were 0.09 mg m⁻² day⁻¹ of CH₄-C, i.e., 43 % lower than that observed by Assouma et al. (2017) under similar edaphoclimatic conditions.

During the studied period, the N₂O fluxes varied from -1,043.12 to 471.37 µg m⁻² h⁻¹ of N₂O-N (Figure 3), and differences were observed among the areas after September 2016. In the dry season, the grazed Caatinga showed the lowest N₂O fluxes, while, in the wet season, the grazed Caatinga presented the highest and positive N₂O fluxes, while the other areas presented negative fluxes (Figure 2). The N₂O fluxes were similar along the evaluation period for the

native Caatinga and buffel grass pasture. Differences among the sampling dates occurred only in grazed Caatinga, with the lowest fluxes between September and December 2015 and the highest fluxes between January and February 2016, months with the largest volumes of cumulative rainfall during the studied period (Figure 2). In drylands, N_2O fluxes are generally constant in the dry season and significantly increase with rainfall or irrigation events, and this pulse in N_2O fluxes in a short period of the year may account for the majority of the N_2O emissions of the year, making the drylands N_2O emissions unique (Hu et al. 2017).

N_2O is formed in the soil mainly by the anaerobic biological process of denitrification, and, even in aerated soils, there are always some anaerobic sites where N_2O may be produced (Signor & Cerri 2013). In dryland ecosystems, these biological processes are subjected to specific climatic conditions, such as scarcity of water and nutrients during the dry season and a pulse of water and nutrients in the wet season following rainfall, which may selectively favor some specific microbial groups like fungi (Hu et al. 2017). There are some evidences that fungal denitrification may be a key mediator of N_2O emissions during the dry seasons in drylands, while classic heterotrophic bacterial denitrification in anaerobic microsites is the main N_2O source during the wet seasons (Hu et al. 2017). Moreover, according to these authors, the nitrification process (the ammonia oxidation pathway and nitrifier denitrification pathway) is also an important source of N_2O emissions in drylands.

Despite the episodes of rains, the N_2O fluxes remained negative in the buffel grass pasture and native Caatinga in January and February 2016. Ribeiro et al. (2016) also observed that N_2O fluxes are similar between areas and negative or close to zero in native Caatinga and in brachiaria cultivated pasture during the rainy season, a fact that they associated to the low N content in the soil in both areas, what is consistent with the results of the present study.

Soil can consume or emit N_2O to the atmosphere, and this consumption depends on its potential to reduce N_2O to N_2 , diffusion of N_2O inside the soil profile and its capacity of dissolution in water within the soil (Chapuis-Lardy et al. 2007). The negative N_2O fluxes observed in the present study, and also reported by Ribeiro et al. (2016), even when rainfall events occurred in the Caatinga biome, may be related to the fast increase in the microbial

activity due to the increment in soil moisture, because water is the main limiting factor for decomposition in semiarid regions (Sharkhuu et al. 2016). This intense microbial activity consumes CO_2 and promotes the formation of some anaerobic sites in the soil, where the complete process of denitrification is favored and leads to higher emissions of N_2 than N_2O . Moreover, C/N and C/P ratios of Caatinga litter (33 and 431, respectively) are higher and may explain the low litter decomposition rates and the N immobilization in the soil during decomposition in this biome (Souto et al. 2009), what is another possibility to explain the small N_2O fluxes in the Caatinga.

Moreover, in February 2016, negative CH_4 fluxes and positive N_2O fluxes were observed in the grazed Caatinga (Figure 2). Similar results were reported by Pan et al. (2021), in a grazed site in Mongolia. According to Le Mer & Roger (2001), the methane consumption in the soil occurs through methanotrophic microorganisms, and it also significantly contributes to nitrification in the rhizosphere.

Therefore, the results of the present study suggest that soil moisture is the main factor limiting the GHG emissions in the Brazilian semiarid region. Thus, when rainfalls occur, under favorable moisture conditions, the residue decomposition by soil microorganisms occurs very intensely, and compounds containing C are decomposed through the aerobic pathway, emitting CO_2 to the atmosphere. This CO_2 fast production consumes soil O_2 , leading to the formation of anaerobic sites, which, with moisture still favorable to microbial reactions, allow the formation of CH_4 and complete denitrification (higher emission of N_2 to the detriment of N_2O), even in the well-drained soil of the studied area.

The total CO_2 emissions during the evaluated period were similar in all areas, while the native Caatinga showed the highest CH_4 and N_2O emissions (Table 2). In the present study, similar CO_2 fluxes between the uses in most parts of the year and the increase in the fluxes due to the occurrence of rainfall (Figure 3), as well as the total similar emissions among the areas (Table 2), confirm that, in this region, the soil moisture is more important for soil respiration than the amount of material available for decomposition. This was also reported by Lima et al. (2020), who highlighted that the soil CO_2 emissions in the Brazilian semiarid region are similar to those in other semiarid areas of the world and vary mainly

Table 2. Cumulative emissions of CO₂, CH₄ and N₂O, between February 2015 and February 2016, in native Caatinga, grazed Caatinga and buffel grass pasture in the Brazilian semiarid.

Area	Cumulative emissions		
	CO ₂ (g m ⁻² CO ₂ -C)	CH ₄ (mg m ⁻² CH ₄ -C)	N ₂ O (mg m ⁻² N ₂ O-N)
Native Caatinga	192.72 ± 35.07	192.73 ± 53.45	95.38 ± 83.48
Grazed Caatinga	296.89 ± 41.64	-33.07 ± 25.04	-1,303.10 ± 428.71
Buffel grass	306.75 ± 55.39	-1.91 ± 39.37	-591.66 ± 225.32

due to soil organic carbon contents, soil temperature and soil moisture.

For the total CH₄ emissions, the difference between native Caatinga and the anthropized areas was equivalent to 210.22 mg m⁻² of CH₄-C. The total N₂O emissions were 1,398.48 mg m⁻² of N₂O-N higher in the native Caatinga than in the grazed Caatinga, during the same time. In addition, the highest cumulative N₂O emissions observed in the native Caatinga (Table 2) may indicate that the N₂O emissions in this area are caused by formation processes different from those observed in grazed areas, as suggested by Hu et al. (2017). According to Lima et al. (2015), the litterfall in the Caatinga contributes with almost 93 kg ha⁻¹ year⁻¹ of N, which can be available to plants and soil microorganisms to be denitrified and emitted to the atmosphere as N₂O or N₂.

The total emissions converted to CO₂-equivalent in the anthropized areas were lower than those observed in the native area (Table 3). The buffel grass pasture area emitted 65 % less GHG than the native area, while the grazed Caatinga showed a reduction of 741 % in the soil GHG emissions in this period. Even if considered together, the anthropized sites showed lower GHG emissions than the native area. However, for the interpretation of total emissions, it is important to take into account that GHG emissions from the soil are dependent on soil organic matter content, and that the higher total emissions in the native

Caatinga may also be explained by its higher soil organic matter content (Table 1). Despite the fact that the soil bulk density was not measured and that it was not possible to calculate the soil C stocks in the evaluated areas, it was possible to compare the soil organic matter content in these areas. Then, the native Caatinga soil organic matter content is 1.68 times higher than for buffel grass pasture and 2.50 times higher than for grazed Caatinga soil.

Therefore, the data of the present study suggest that the GHG soil emissions from grazed areas in the Caatinga biome are not higher than in the native Caatinga, what is an important indication of the environmental sustainability of the evaluated agrosilvopastoral system. However, the C balance of this silvopastoral system must also consider the C stocks in the soil and the enteric CH₄ emissions by the goats in the area. These aspects were not addressed in the present study, but should be considered in the future. Additionally, it is very important to take into account the GHG emissions in the pen where the goats spend the night, which is an important point for future investigation and represents a differential for the Caatinga goat production system, in comparison with other animal production systems practiced in other Brazilian regions, in which the animals usually feed and spend the night in the same paddock.

Finally, Caatinga is a large and very diverse biome, in terms of floristic composition and edaphoclimatic conditions, and, as highlighted by Silva

Table 3. Cumulative emissions (CO₂-equivalent) of CO₂, CH₄ and N₂O, between February 2015 and February 2016, in native Caatinga, grazed Caatinga and buffel grass pasture in the Brazilian semiarid.

Area	Cumulative emissions			Total emissions (g m ⁻² CO ₂ -C-eq)	Total (Mg ha ⁻² CO ₂ -C-eq)
	CO ₂	CH ₄	N ₂ O		
	g m ⁻² CO ₂ -C-eq				
Native Caatinga	192.72	6.42	46.46	52.89	0.53
Grazed Caatinga	296.89	-1.10	-634.80	-339.01	-3.39
Buffel grass	306.75	-0.06	-288.22	18.46	0.18

Conversion used: CO₂-equivalent = 25 * (CH₄ * 16/12); CO₂-equivalent = 310 * (N₂O * 44/28).

et al. (2020), it presents low resilience in periods of severe droughts. This diversity should be considered in future studies on GHG emissions both in native areas and in agroecosystems, and also in the development of mitigation practices, which have to be observed in order to avoid land degradation and desertification.

CONCLUSIONS

1. Rainfall events in the Caatinga biome are associated with higher CO₂ fluxes, lower CH₄ fluxes and increments in N₂O fluxes, and are the main factor limiting greenhouse gases (GHG) emissions in the Brazilian semiarid region;
2. CO₂ emissions are similar among native Caatinga, grazed Caatinga and buffel grass. Rain increments the N₂O fluxes, but not sufficiently to make them positive in anthropized areas. Negative CH₄ emissions are also observed in soils of grazed areas;
3. For the Caatinga, areas under grazing (grazed Caatinga and buffel grass pasture) show lower GHG fluxes, when compared to the native Caatinga, being an important indication of the environmental sustainability of the silvopastoral activities in this biome.

ACKNOWLEDGMENTS

The authors thank the Embrapa Semiárido, the Post-Graduation Program in Animal Science of the Universidade Federal do Vale do São Francisco and Coordenação de Aperfeiçoamento de Pessoal de Nível Superior (Capes). This study was supported by the Empresa Brasileira de Pesquisa Agropecuária (Embrapa) (grant number 01.10.06.001.09.00).

REFERENCES

- ALVES, B. J. R.; SMITH, K. A.; FLORES, R. A.; CARDOSO, A. S.; OLIVEIRA, W. R. D.; JANTALIA, C. P.; URQUIAGA, S.; BODDEY, R. M. Selection of the most suitable sampling time for static chambers for the estimation of daily mean N₂O flux from soils. *Soil Biology and Biochemistry*, v. 46, n. 1, p. 129-135, 2012.
- ASSAD, E. D.; BUAINAIN, A. M.; PINTO, H. S.; DUARTE, V. S.; SOUSA, M. R. de. Climate changes: challenges for Brazil. In: DHIRENDRA, K. V. (ed.). *Climate change, sustainable development & human security*. Plymouth: Lexington Books, 2013. p. 169-199.
- ASSOUMA, M. H.; SERÇA, D.; GUÉRIN, F.; BLANFORT, V.; LECOMTE, P.; TOURÉ, I.; ICKOWICKZ, A.; MANLAY, R. J.; BERNOUX, M.; VAYSSIÈRES, J. Livestock induces strong spatial heterogeneity of soil CO₂, N₂O and CH₄ emissions within a semiarid sylvo-pastoral landscape in west Africa. *Journal of Arid Land*, v. 9, n. 2, p. 210-221, 2017.
- BRASIL. Instituto Nacional de Meteorologia. *Normais climatológicas do Brasil 1981-2010*. 2018. Available at: <https://portal.inmet.gov.br/normais>. Access on: Mar. 01, 2022.
- BRASIL. Ministério da Ciência, Tecnologia, Inovações e Comunicações. Coordenação Geral do Clima. *Estimativas anuais de emissões de gases de efeito estufa no Brasil*. 5. ed. Brasília, DF: Ministério da Ciência, Tecnologia, Inovações e Comunicações, 2020.
- BRITO, L. F.; AZENHA, M. V.; JANUSCKIEWICZ, E. R.; CARDOSO, A. S.; MORGADO, E. S.; MALHEIROS, E. B.; LA SCALA JUNIOR, N.; REIS, R. A.; RUGGIERI, A. C. Seasonal fluctuation of soil carbon dioxide emission in differently managed pastures. *Agronomy Journal*, v. 107, n. 3, p. 957-962, 2015.
- CHAPUIS-LARDY, L.; WRAGE, N.; METAY, A.; CHOTTE, J.; BERNOUX, M. Soils, a sink for N₂O?: a review. *Global Change Biology*, v. 13, n. 1, p. 1-17, 2007.
- CHEN, J.; ZHOU, X.; WANG, J.; HRUSKA, T.; SHI, W.; CAO, J.; ZHANG, B.; XU, G.; CHEN, Y.; LUO, Y. Grazing exclusion reduced soil respiration but increased its temperature sensitivity in a meadow grassland on the Tibetan plateau. *Ecology and Evolution*, v. 6, n. 3, p. 675-687, 2016.
- FERNANDES, M. F.; CARDOSO, D.; QUEIROZ, L. P. An updated plant checklist of the Brazilian Caatinga seasonally dry forests and woodlands reveals high species richness and endemism. *Journal of Arid Environments*, v. 174, e104079, 2020.
- HOLANDA, A.; LÍCIA, A.; FREIRE, F.; SOUSA, F.; RAMOS, S.; ALVES, A. Aporte de serapilheira e nutrientes em uma área de Caatinga. *Ciência Florestal*, v. 27, n. 2, p. 621-633, 2017.
- HU, H.; TRIVEDI, P.; HE, J.; SINGH, B. K. Microbial nitrous oxide emissions in dryland ecosystems: mechanisms, microbiome and mitigation. *Environmental Microbiology*, v. 19, n. 12, p. 4808-4828, 2017.
- INSTITUTO BRASILEIRO DE GEOGRAFIA E ESTATÍSTICA (IBGE). *Censo agropecuário*. 2017. Available at: <https://sidra.ibge.gov.br/pesquisa/censo-agropecuário/censo-agropecuário-2017>. Access on: Mar. 10, 2022.

- INTERGOVERNMENTAL PANEL ON CLIMATE CHANGE (IPCC). *Climate change 2021: the physical science basis*. Cambridge: Cambridge University Press, 2021.
- INTERGOVERNMENTAL PANEL ON CLIMATE CHANGE (IPCC). *Climate change 2014: impacts, adaptation, and vulnerability*. Cambridge: Cambridge University Press, 2014.
- LE MER, J.; ROGER, P. Production, oxidation, emission and consumption of methane by soils: a review. *European Journal of Soil Biology*, v. 37, n. 1, p. 25-50, 2001.
- LIMA, J. R. S.; SOUZA, R. M. S.; SANTOS, E. S.; SOUZA, E. S.; OLIVEIRA, J. E. S.; MEDEIROS, E. V.; PESSOA, L. G. M.; ANTONINO, A. C. D.; HAMMECKER, C. Impacts of land use changes on soil respiration in the semiarid region of Brazil. *Revista Brasileira de Ciência do Solo*, v. 44, e0200092, 2020.
- LIMA, R. P.; FERNANDES, M. M.; FERNANDES, M. R. M.; MATRICARDI, E. A. T. Aporte e decomposição da serapilheira na Caatinga no sul do Piauí. *Floresta e Ambiente*, v. 22, n. 1, p. 42-49, 2015.
- MARENGO, J. A.; JONES, R.; ALVES, L. M.; VALVERDE, M. C. Future change of temperature and precipitation extremes in South America as derived from the PRECIS regional climate modeling system. *International Journal of Climatology*, v. 29, n. 15, p. 2241-2255, 2009.
- MOURA, M. S. B.; ESPÍNOLA SOBRINHO, J.; SILVA, T. G. F.; SOUZA, W. M. Aspectos meteorológicos do semiárido brasileiro. In: XIMENES, L. F.; SILVA, M. S. L.; BRITO, L. T. L. (org.). *Tecnologias de convivência com o semiárido brasileiro*. Fortaleza: Banco do Nordeste do Brasil, 2019. p. 85-104.
- NIETO, M. I.; BARRANTES, O.; PRIVITELLO, L.; REINÉ, R. Greenhouse gas emissions from beef grazing systems in semiarid rangelands of central Argentina. *Sustainability*, v. 10, e4228, 2018.
- PAN, H.; FENG, H.; LIU, Y.; LAI, C.; ZHUGE, Y.; ZHANG, Q.; TANG, C.; DI, H.; ZHONGJUN, J.; GUBRY-RANGIN, C.; LI, Y.; XU, J. Grazing weakens competitive interactions between active methanotrophs and nitrifiers modulating greenhouse-gas emissions in grassland soils. *ISME Communications*, v. 1, e74, 2021.
- RANGEL, J. H. A.; MORAES, S. A.; TONUCCI, R.; AMARAL, A. J.; ZONTA, J. H.; SOUZA, S. F.; SANTOS, R. D.; MUNIZ, E. N.; PIOVEZAN, U. Sistemas de integração lavoura-pecuária-floresta: uma análise temporal de sua utilização no semiárido brasileiro. *Revista Científica de Produção Animal*, v. 22, n. 2, p. 81-89, 2020.
- RIBEIRO, K.; SOUZA-NETO, E. R.; CARVALHO JUNIOR, J. A.; LIMA, J. R. S.; MENEZES, R. S. C.; DUARTE-NETO, J.; GUERRA, G. S.; OMETTO, J. P. H. B. Land cover changes and greenhouse gas emissions in two different soil covers in the Brazilian Caatinga. *Science of the Total Environment*, v. 571, n. 1, p. 1048-1057, 2016.
- ROCHETTE, P.; ERIKSEN-HAMEL, N. S. Chamber measurements of soil nitrous oxide flux: are absolute values reliable? *Soil Science Society of America Journal*, v. 72, n. 2, p. 331-342, 2008.
- SANTOS, H. G. dos; JACOMINE, P. K. T.; ANJOS, L. H. C. dos; OLIVEIRA, V. A. de; LUMBRERAS, J. F.; COELHO, M. R.; ALMEIDA, J. A. de; ARAUJO FILHO, J. C. de; OLIVEIRA, J. B. de; CUNHA, T. J. F. *Sistema brasileiro de classificação de solos*. 5. ed. Brasília, DF: Embrapa, 2018.
- SHARKHUU, A.; PLANTE, A. F.; ENKHMANDAL, O.; GONNEAU, C.; CASPER, B. B.; BOLDGIV, B.; PETRAITIS, S. Soil and ecosystem respiration responses to grazing, watering and experimental warming chamber treatments across topographical gradients in northern Mongolia. *Geoderma*, v. 269, n. 1, p. 91-98, 2016.
- SIGNOR, D.; CERRI, C. E. P. Nitrous oxide in agricultural soils: a review. *Pesquisa Agropecuária Tropical*, v. 43, n. 3, p. 322-338, 2013.
- SIGNOR, D.; CERRI, C. E. P.; CONANT, R. N₂O emissions due to nitrogen fertilizer applications in two regions of sugarcane cultivation in Brazil. *Environmental Research Letters*, v. 8, e015013, 2013.
- SILVA, M. V.; PANDORFI, H.; LOPES, P. M. O.; SILVA, J. L. B.; ALMEIDA, G. L. P.; SILVA, D. A. O.; SANTOS, A.; RODRIGUES, J. A. M.; BATISTA, P. H. D.; JARDIM, A. M. R. F. Pilot monitoring of Caatinga spatial-temporal dynamics through the action of agriculture and livestock in the Brazilian semiarid. *Remote Sensing Applications: Society and Environment*, v. 19, e100353, 2020.
- SOUTO, C.; SOUTO, J. S.; SANDOS, R. V.; BAKKE, I. A. Características químicas da serapilheira depositada em área de Caatinga. *Revista Caatinga*, v. 22, n. 1, p. 264-272, 2009.
- UNITED STATES DEPARTMENT OF AGRICULTURE (USDA). Soil Survey Staff. *Keys to soil taxonomy*. 12. ed. Washington, DC: USDA-Natural Resources Conservation Service, 2014.
- WU, X.; YAO, Z.; BRÜGGEMANN, N.; SHEN, Z. Y.; WOLF, B.; DANNENMANN, M.; ZHENG, X.; BUTTERBACH-BAHL, K. Effects of soil moisture and temperature on CO₂ and CH₄ soil-atmosphere exchange of various land use/cover types in a semiarid grassland in inner Mongolia, China. *Soil Biology and Biochemistry*, v. 42, n. 5, p. 773-787, 2010.