



Andean Geology

ISSN: 0718-7092

revgeologica@sernageomin.cl

Servicio Nacional de Geología y Minería
Chile

Verdecchia, Sebastián O.; Collo, Gilda; Baldo, Edgardo G.
Polyphase white mica growth in low-grade metapelites from La Cébila Metamorphic Complex
(Famatinian Belt, Argentina): evidence from microstructural and XRD investigations
Andean Geology, vol. 38, núm. 2, julio, 2011, pp. 268-283
Servicio Nacional de Geología y Minería
Santiago, Chile

Available in: <http://www.redalyc.org/articulo.oa?id=173919930002>

- How to cite
- Complete issue
- More information about this article
- Journal's homepage in redalyc.org

redalyc.org

Scientific Information System
Network of Scientific Journals from Latin America, the Caribbean, Spain and Portugal
Non-profit academic project, developed under the open access initiative

Polyphase white mica growth in low-grade metapelites from La Cébila Metamorphic Complex (Famatinian Belt, Argentina): evidence from microstructural and XRD investigations

Sebastián O. Verdecchia¹, Gilda Collo¹, Edgardo G. Baldo¹

¹ CICTERRA-Consejo Nacional de Investigaciones Científicas y Técnicas (CONICET)-Universidad Nacional de Córdoba, Facultad de Ciencias Exactas, Físicas y Naturales, Av. Vélez Sarsfields 1611, CP. X5016GCA Córdoba, Argentina.
sverdecchia@efn.uncor.edu; gcollo@efn.uncor.edu; ebaldo@efn.uncor.edu

ABSTRACT. Two tectono-thermal metamorphic events, M_1 - D_1 (S_1 , with associated white mica and chlorite: WM_1 - Chl_1) and M_2 - D_2 (S_2 , with development of WM_2 - Chl_2), are established from polyphase white mica growth for low-grade units from the Ordovician metasedimentary successions of La Cébila Metamorphic Complex in the Famatinian belt (western-central Argentina). The thermobarometric characterization of the M_1 main event was carried out by means of clay-mineral analysis and crystallo-chemical parameter measurements. Epizonal (temperatures between 300 and 400°C) and low-pressure conditions are suggested for M_1 event, based in Kübler index values ranging from 0.23 to 0.17 $\Delta^\circ 2\theta$, white mica b parameter values between 9.004 and 9.022 Å (mean of 9.014 Å, $n=16$) and Si contents between 3.13-3.29 a.p.f.u. Temperatures of ~180-270°C are estimated for the M_2 event, with Kübler index values ranging from 0.31 to 0.46 $\Delta^\circ 2\theta$. The M_1 - D_1 event of La Cébila could be linked to high-strain heating tectono-metamorphic Ordovician regime recorded in others complexes from Famatinian foreland region of Sierras Pampeanas.

Keywords: Sierras Pampeanas, Low pressure, Kübler index, White mica b parameter.

RESUMEN. Crecimiento polifásico de mica blanca en metapelitas de bajo grado del Complejo Metamórfico La Cébila (Faja Famatiniana, Argentina): evidencias a partir de investigaciones microestructurales y de DRX. Dos eventos tectono-metamórficos fueron establecidos a partir de la blastesis superpuesta de mica blanca en sucesiones metasedimentarias ordovícicas de bajo grado del Complejo Metamórfico La Cébila, cinturón Famatiniano (centro oeste de Argentina): M_1 - D_1 (S_1 , con blastesis asociada de mica blanca y clorita: WM_1 - Chl_1) y M_2 - D_2 (S_2 , con desarrollo de WM_2 - Chl_2). La caracterización termobarométrica del evento principal M_1 fue llevada a cabo a través del análisis de minerales de arcilla y de la medición de parámetros cristalquímicos. Las condiciones de epizona con temperaturas entre 300 y 400°C, y baja presión fueron estimadas para el evento M_1 sobre la base de valores de índice de Kübler de 0,23 a 0,17 $\Delta^\circ 2\theta$, parámetro b de la mica blanca entre 9,004 y 9,022 Å (valor medio de 9,014 Å, $n=16$) y contenidos de Si entre 3,13-3,29 a.p.f.u. Se estimaron temperaturas de ~180-270°C para el evento M_2 , con valores de índice de Kübler entre 0,31 y 0,46 $\Delta^\circ 2\theta$. El evento M_1 - D_1 registrado en La Cébila podría ser vinculado al evento tectono-metamórfico ordovícico con calentamiento bajo un régimen de alta deformación ocurrido en otros complejos de la región del antepaís famatiniano de las Sierras Pampeanas.

Palabras clave: Sierras Pampeanas, Baja presión, Índice de Kübler, Parámetro b de la mica blanca.

1. Introduction

The Early Cambrian to Late Ordovician record of South American Central Andes comprises widespread igneous, metamorphic and sedimentary complexes forming the southwestern margin of Gondwana in the Early Paleozoic (*e.g.*, Pankhurst and Rapela, 1998; Chew *et al.*, 2007; Ramos, 2008). In the central and northwestern regions of Argentina (between 22°S and 33°S), the Ordovician record is represented by the Famatinian orogenic belt (Aceñolaza and Toselli, 1976), with the main outcrops situated within the Puna, Cordillera Oriental and the eastern Sierras Pampeanas (Fig. 1a). Although different geotectonic contexts have been proposed for the Famatinian orogeny evolution (*e.g.*, subduction processes followed by collision of para-autochthonous or exotic terranes; Thomas and Astini, 1996; Rapela *et al.*, 1998; Aceñolaza *et al.*, 2002; Ramos, 2008 and references therein; crustal shortening and extension in a mobile belt setting; Lucassen *et al.*, 2000), most of the authors agree with the development of a complex back-arc basin with a high-thermal regime (*e.g.*, Rapela *et al.*, 1998; Astini and Dávila, 2004; Büttner, 2009; Coira *et al.*, 2009). The subduction of oceanic lithosphere along the continental margin allowed the development of a widespread continental magmatic arc (Famatinian magmatism, *ca.* 460-480 Ma; Rapela *et al.*, 2001; Viramonte *et al.*, 2007 and references therein; Dahlquist *et al.*, 2008), and of low- to medium-pressure metamorphic complexes from sedimentary protoliths and pre-Ordovician metamorphic and igneous basement (Büttner *et al.*, 2005; Murra and Baldo, 2006; Steenken *et al.*, 2006; Collo *et al.*, 2008; Otamendi *et al.*, 2008). The evolution of the arc overlapped in time with the deposition of marine and volcanoclastic successions within the associated foreland region (Late Cambrian to Middle Ordovician; Bahlburg, 1991; Astini, 2003 and references therein; Verdecchia *et al.*, 2007).

Cébila Metamorphic Complex (previously named La Cébila Formation, González Bonorino, 1951), located within the Famatinian belt is composed of a variety of metamorphic and igneous rocks (Espizúa and Caminos, 1979; Fig. 1b), including low- to high-grade metasedimentary rocks metamorphosed under low-pressure conditions (Verdecchia, 2009). An Early Ordovician depositional age has been recently constrained for this complex (Verdecchia *et al.*, 2007), which makes its previously assumed

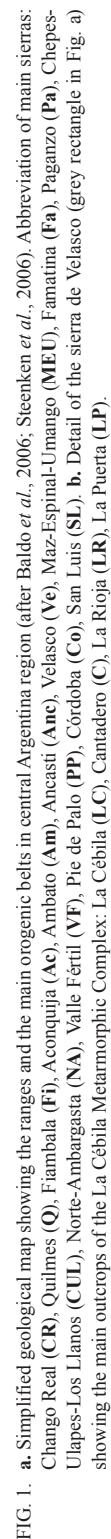
association with the Neoproterozoic to Early Cambrian Pampean Orogeny (*e.g.*, Zimmermann, 2005) unlikely.

Its location, immediately east of the Famatinian volcanic arc, its well-constrained depositional age and the relative lack of data related to the tectono-thermal evolution at this latitude makes the La Cébila Metamorphic Complex an interesting area for the understanding of the Famatinian foreland evolution. In this work, we present X-ray diffraction analyses of clay minerals and crystallo-chemical parameters such as the Kübler index and white mica *b* parameter carried out in the very low- to low-grade rocks within the La Cébila. The tectono-metamorphic events with their associated thermobarometric conditions, as well as some retrograde diagenetic processes, have been established in order to understand the post-depositional history of this complex.

2. Geological setting

The Early to Middle Ordovician metasedimentary rocks of La Cébila Metamorphic Complex are located in the eastern-central part of the Famatinian belt, outcropping discontinuously along the eastern edge of the sierra de Velasco (Fig. 1b). This range is mainly composed of Ordovician peraluminous to metaluminous granitic rocks (*e.g.*, ortogneiss Antinaco complex and Mazán granite; Pankhurst *et al.*, 2000; Toselli *et al.*, 2007) and locally intruded by undeformed Carboniferous granitic plutons such as the San Blas, Huaco, and Sanagasta granites (Dahlquist *et al.*, 2006; Grosse *et al.*, 2008).

The outcrops of La Cébila Metamorphic Complex are located in: **1.** quebrada de La Cébila, **2.** quebrada de Cantadero, **3.** quebrada de La Rioja, and **4.** La puerta de Arauco (Fig. 1b). The low-grade metamorphic successions are found in areas 1 and 2. This complex is composed of phyllites, metapsammites, quartzites, micaceous and quartz-micaceous schists, gneisses and migmatites (*e.g.*, Espizúa and Caminos, 1979; Verdecchia, 2009). The metasedimentary rocks are intruded by Ordovician granitic plutons (*e.g.*, Antinaco complex, 476.4 ± 1.5 and 461 ± 2.2 Ma U-Pb ID-TIMS monazite intrusion ages in quebrada de La Rioja area; De los Hoyos *et al.*, 2008; see Fig. 1b) and discordant pegmatitic dikes (Verdecchia, 2009), are partially covered by the Carboniferous continental successions of the Trampeadero Formation (Gutiérrez and Barreda, 2006), and by Cenozoic sediments.



The La Cébila Metamorphic Complex was traditionally correlated with the older Puncoviscana Formation and equivalents (*e.g.*, Zimmermann, 2005; Fig. 1a). However, the Early Ordovician primary age (Floian: 472-479 Ma; ICS Stratigraphic Chart, Ogg, 2009) of this complex has been recently established biostratigraphically in quartzites of quebrada La Cébila area (Fig. 1b; Verdecchia *et al.*, 2007). U-Pb isotope data obtained from detrital zircon from the same lithologic unit, show Mesoproterozoic, Neoproterozoic and Cambrian ages but no Ordovician populations (*cf.* Rapela *et al.*, 2007), with a minimum peak age of ~530 Ma. Based on these data, the La Cébila Metamorphic Complex was interpreted as part of a shallow-water marine succession within a siliciclastic platform in the Ordovician foreland region, and coeval with the deposition of volcano-sedimentary successions of the Suri Formation associated with the volcanic arc to the west (*e.g.*, Astini *et al.*, 2004; Verdecchia *et al.*, 2007). However, the absence of Ordovician zircon ages in this complex indicates sedimentation without influence of Famatinian volcanic sources (Verdecchia and Baldo, 2010). Furthermore, pre-Ordovician age populations together with geochemical analysis, compatible with acidic arc sources, obtained from this complex have been related with provenance from recycling of older units from the eastern Pampean belt and the Río de La Plata craton (Verdecchia and Baldo, 2010).

The metamorphic grade in the La Cébila Metamorphic Complex increases from very low- and low-grade in the east, to medium to high-grade toward the west in quebrada de La Cébila and quebrada de Cantadero areas (Verdecchia, 2009; Fig. 2). The very low- and low-grade metasedimentary rocks of La Cébila Metamorphic Complex comprise a succession of kilometer-thick phyllites and metapsammitic layers, with some subordinate quartzitic layers (Figs. 2, 3a, b), with a general NNE-SSW strike and NW high dip. In the quebrada de La Cébila area, the low-grade units (~2.5 km wide; Fig. 2) are in tectonic contact along a ductile shear belt with medium-grade andalusite-cordierite schists. To the SE, the low-grade succession is faulted and tectonically overlaid by the high-grade migmatites and granites of sierra de Ambato complex. In the quebrada de Cantadero area, 45 km southeast from quebrada de La Cébila area, the low-grade succession (~7 km width; Fig. 2) grades into micaceous and quartz-micaceous schists with a biotite-cordierite parageneses.

3. Sampling and clay mineral analysis

Clay-size fraction (<2 μm) samples for X-ray diffraction analysis were prepared following the recommendations of Moore and Reynolds (1997). The <2 μm fraction, assumed to be representative of the neoformed and transformed phases and conventionally used for main crystallographic index measurements, was separated from 14 samples of metapelites and 3 samples of fine-grained metapsammites. Clay-mineral composition was established by the comparison of orientated aggregates that were air-dried (AD), ethylene-glycol solvated (EG; 24 hours), and heated at 500°C (H_{500} ; 4 hours). X-ray analyses were determined with Philips PW1050 (INGEIS) and X-Pert Pro (Departamento de Físico Química-UNC) diffractometers, employing Cu radiation from 4 to 30°2 θ with a step size of 0.03°2 θ and a count time of 0.5 s per step. Clay-mineral phases were semi-quantified using MIF factors and the recommendations of Moore and Reynolds (1997).

The Kübler index (KI; Kübler, 1968; Kisch, 1991) was measured in the white mica (001) reflection in both AD and EG oriented clay mineral aggregates and KI_{CIS} values (CIS: Crystallinity Index Standard, Warr and Rice, 1994) were established from the regression equations for the diffractometers employed. The b parameter of white mica (Sassi, 1972; Sassi and Scolari, 1974; Guidotti and Sassi, 1986) was measured in rock slices oriented perpendicular to the main foliation (S_1 ; see below); the (211) reflection of quartz, positioned at ~1.541 Å, was used as internal standard. The chemical composition of white micas was established through SEM-EDX (Energy Dispersive X-ray spectrometry) analysis on carbon-coated polished thin sections of the studied samples. We used a Zeiss DSM950 SEM and a Variable Pressure SEM at the Centro de Instrumentación Científica (Universidad de Granada). The structural formulae of dioctahedral micas were calculated considering 22 negative charges and 0.45 $Fe^{3+}/(Fe^{2+}+Fe^{3+})$ ratio (*cf.* Guidotti *et al.*, 1994).

4. Low-grade units in La Cébila Metamorphic Complex

4.1. Macrostructural characterization

Original sedimentary bedding (S_0) is preserved in the low-grade successions and represented by a decimeter to meter thick alternating phyllite and

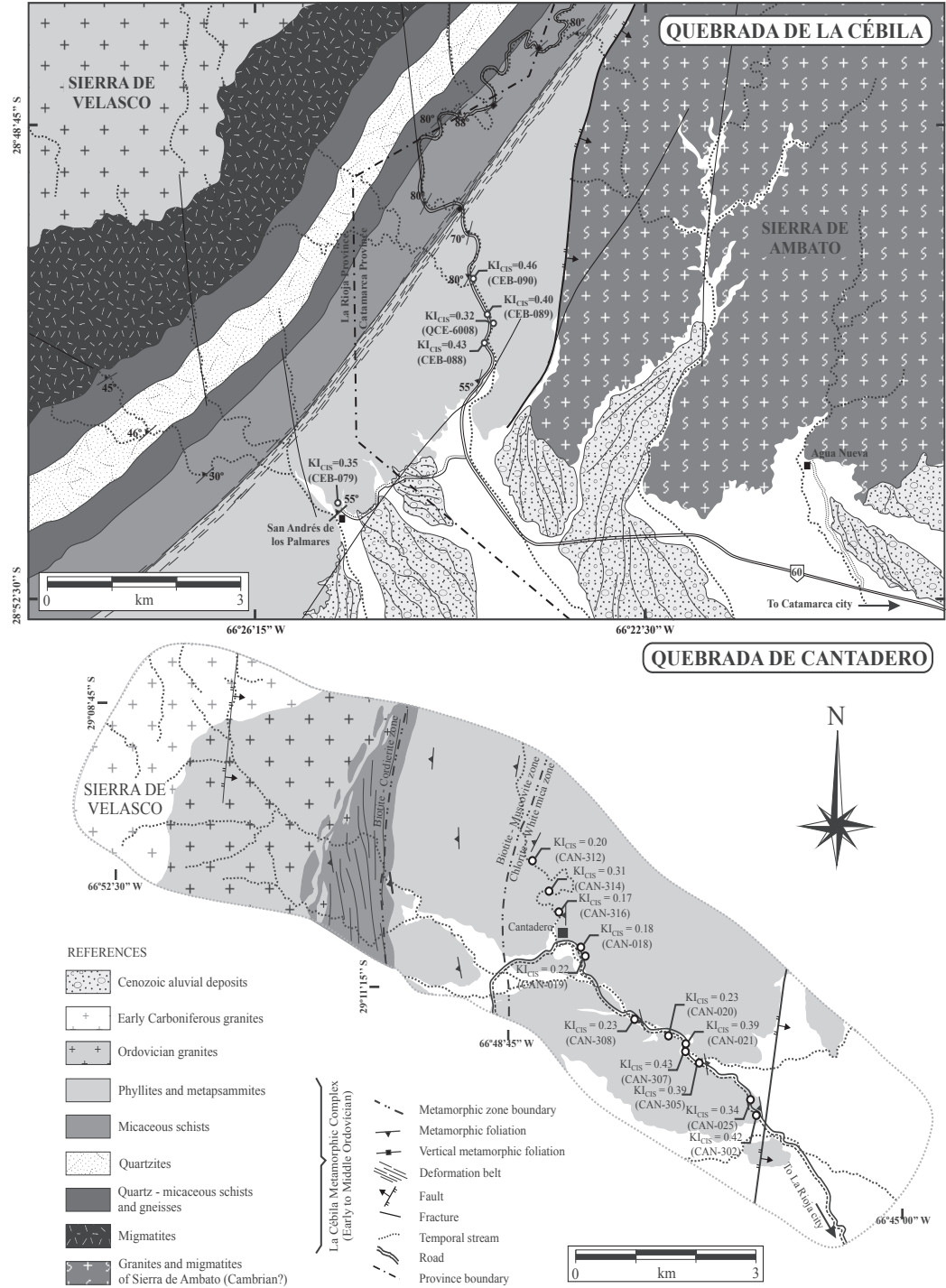


FIG. 2. Schematic geological maps of the quebrada de La Cébila and the quebrada de Cantadero areas (see white rectangle in Fig. 1b for location). Sampling points and measured KI_{CIS} values are shown.




FIG. 3. **a, b.** Low-grade metamorphic sequences (phyllites, metapsammites and quartzites) in La Cébila Metamorphic Complex. **c.** S_1 foliation at outcrop scale, which is strongly penetrative in phyllites. **d, e.** S_2 axial plane foliation at outcrop scale, more pervasive in the quebrada de Cantadero area (**d**) than in the quebrada de La Cébila area (**e**). **f-j.** Photomicrographs of phyllites. **f, g.** folding of S_0 (alternation of phyllosilicate and quartz-plagioclase layers) and development of S_1 and S_2 foliations. Note in (**f**) veinlets of chlorite discordant to S_0 - S_1 and deformed during D_2 (F_2 - S_2). **h.** Detail of S_1 developing a continuous cleavage. **e, f.** S_2 crenulation cleavage formed by orientated WM_2 and Chl_2 . Figures **a, c, d, f, h** and **i**: quebrada de Cantadero area; **b, e, g** and **j**: quebrada de La Cébila area.

metapsammite layers (Figs. 3a, b). These metasedimentary rocks also show two penetrative secondary foliations (S_1 and S_2 , Figs. 3c, d, e). The S_1 foliation, predominantly subparallel to S_0 and most prominently developed, is oriented parallel to the axial surface of F_1 folds associated with a ductile deformation episode (D_1). The F_1 folds are characterized by tight to close inter-limb angle, some meters in wavelength, and they are well developed in the metapelitic levels. This main foliation is overprinted by a weak second folding phase (F_2) with an associated crenulation foliation (S_2), subparallel to S_1 .

4.2. Petrography

The phyllites are characterized by >50% phyllosilicate content, well-developed cleavage, and green, grey and black colour. Their mineral assemblage is composed of fine-grained white mica, quartz, chlorite, plagioclase, K-feldspar, and calcite. Rocks with <50%

phyllosilicates were defined as metapsammites and rocks with >80% quartz were classified as quartzites. Metapsammites and quartzites have coarser grain size (>0.05 mm), less-defined cleavage and an overall grey colour. Their mineral assemblage is composed of quartz, white mica, chlorite, plagioclase and scarce calcite. The low-grade rocks have detrital accessory phases such as ilmenite, zircon, apatite, tourmaline and opaque minerals. No biotite neoblasts were identified in the studied sequence.

Fine-grained white mica (WM) was characterized as the most abundant phyllosilicate phase through X-ray diffraction (see section below: Clay-size fraction mineral assemblages) and microscopic observations. Two textural varieties of white mica and chlorite were recognized: WM_1+Chl_1 and WM_2+Chl_2 (mineral abbreviations follow Kretz, 1983, except WM for white mica), associated to S_1 and S_2 respectively. Physical characteristics are similar for both varieties, with grains <0.03-0.1 mm long and weak-to-moderate undulose




FIG. 4. **a-c.** Photomicrographs of metapsammites from the quebrada de Cantadero area. **a.** inequigranular coarse-grained layers showing deformed edges of quartz grains and concave-convex boundaries. **b.** Continuous foliation (S_1) defined by aligned WM_1 and Chl_1 . **c.** Fine-grained layer with preferred orientation of WM_1 and Chl_1 and grain shape of quartz-plagioclase (S_1). **d-e.** Photomicrographs of calcite-quartz veinlets from quebrada de La Cébila area. **d.** Deformed grains of calcite and quartz. Calcite grains show widened twins, while quartz presents irregular grain boundaries and undulose extinction, consistent with grain boundary migration. **e-f.** Deformed calcite grains with wide and bent twins. Note the lens-like twin shape and irregular twin boundaries (**f**).

extinction. Scarce larger (<0.4 mm) and irregular shaped muscovite was also identified, with moderate to intense undulose extinction, and is interpreted as detrital. Quartz is anhedral, with grains <0.1 mm long in phyllites and <0.7 mm long in metapsammities and quartzites. All quartz grains show undulose extinction and irregular grain boundaries related to grain boundary migration (cf. Passchier and Trouw, 2005). Plagioclase (<0.15 mm long) displays anhedral grain shapes and polysynthetic twinning; it frequently exhibits weak alteration to fine-grained white mica and kaolinite. K-feldspar appears as scarce thick clasts (>0.2 mm) surrounded by the fine-grained matrix.

4.3. Microstructural analysis

The primary layering (S_0) (<1-5 mm thick in phyllites and <3-20 mm in metapsammities) is defined by grain size variations, variable thickness of layers and compositional variations, specifically variable proportions of quartz, feldspar, and phyllosilicates (Figs. 3f, g). In coarse-grained metapsammitic layers the quartz grains show undulose extinction, subgrains and concave-convex boundaries; they could either be associated with inherited features from the protolith, pressure-solution during pre-metamorphic diagenesis, or with the syn-metamorphic development of foliation (Fig. 4a).

Secondary foliations (S_1 and S_2) are well developed in phyllites and weakly developed in metapsammities and quartzites. In phyllites, S_1 is defined by oriented WM_1 and Chl_1 in phyllosilicate layers (<1-5 mm thick) and preferred orientation of quartz and feldspar grain-shapes in quartz-feldspatic layers (1-7 mm thick) (Figs. 3f, g). In metapsammities and quartzites S_1 is defined as a continuous foliation with weak to moderate grain-shape orientation of quartz and feldspars with a minor percentage of oriented phyllosilicate minerals (Figs. 4a, b, c).

S_2 is less well-developed than S_1 and appears as a discrete axial plane foliation due to symmetric to asymmetric crenulation of S_1 (Figs 3f, g, i, j). S_2 is defined by oriented blastesis WM_2 and Chl_2 in thin cleavage domains (<0.5 mm thick) alternating with microlithons. However, in the quebrada de La Cébila area S_2 is defined by preferential concentration of opaque phases in very thin layers (<0.1 mm), consistent with dissolution creep processes, and less intense development of blastic white mica (Figs. 3e, g, j). In the quebrada de Cantadero area S_2 constitutes a well-developed discontinuous foliation

TABLE 1. SEMIQUANTIFICATION OF CLAY MINERAL PHASES IN THE <2 μ m FRACTION OF METASEDIMENTARY SAMPLES FROM LA CÉBILA METAMORPHIC COMPLEX.

Samples	WM	Chl	Sm	Kln	Chl/Vm
<i>Quebrada de La Cébila area</i>					
CEB-079b	78	22	-	NQ	-
CEB-088	83	17	-	-	-
CEB-089	80	20	-	-	-
CEB-090	66	21	12	-	-
QCE-6008	81	19	-	-	-
<i>Eastern quebrada de Cantadero area</i>					
CAN-020	76	14	24	-	-
CAN-021	73	27	-	-	-
CAN-025	82	-	-	18	-
CAN-302	42	-	-	58	-
CAN-305	38	11	-	51	-
CAN-308	39	41	-	20	-
<i>Central-western quebrada de Cantadero area</i>					
CAN-018	61	39	-	-	-
CAN-019	56	27	17	-	-
CAN-312	83	17	-	-	-
CAN-314	NQ	NQ	-	-	NQ
CAN-316	56	44	-	-	NQ

Notes: **1.** Abbreviations: vermiculite (**VM**), smectite (**SM**), not quantified (**NQ**); **2.** Values expressed in percentage.

in the eastern sector and is frequently highlighted by iron oxide concentrations (Figs. 3d, f, h, i).

Another feature observed in the metasedimentary rocks is the presence of veinlets (<1 mm thick) which were classified into five types according to their mineral composition: **A.** quartz veinlet; **B.** quartz-calcite veinlet; **C.** calcite veinlet; **D.** chlorite veinlet (radial habit), and **E.** veinlets rich in opaque minerals. These veinlets are generally discordant to S_0/S_1 and affected by the D_2 event associated with S_2 development, as is shown by deformed chlorite veinlets (Fig. 3f) and quartz and quartz-calcite veinlets (with deformed twins in calcite, Figs. 4d, e, f). However, veinlets rich in opaque minerals are discordant to concordant to S_2 , suggesting that they could be contemporaneous with or younger than D_2 . These opaque veins were observed in macroscopic and microscopic scale (see iron oxide veins in Fig. 3d). Deformed grains of calcite in quartz-calcite veinlets from quebrada de La Cébila show widened twins, bent twins, lens-like twin shape and irregular twin boundaries (Figs. 4e, f). These twin geometries

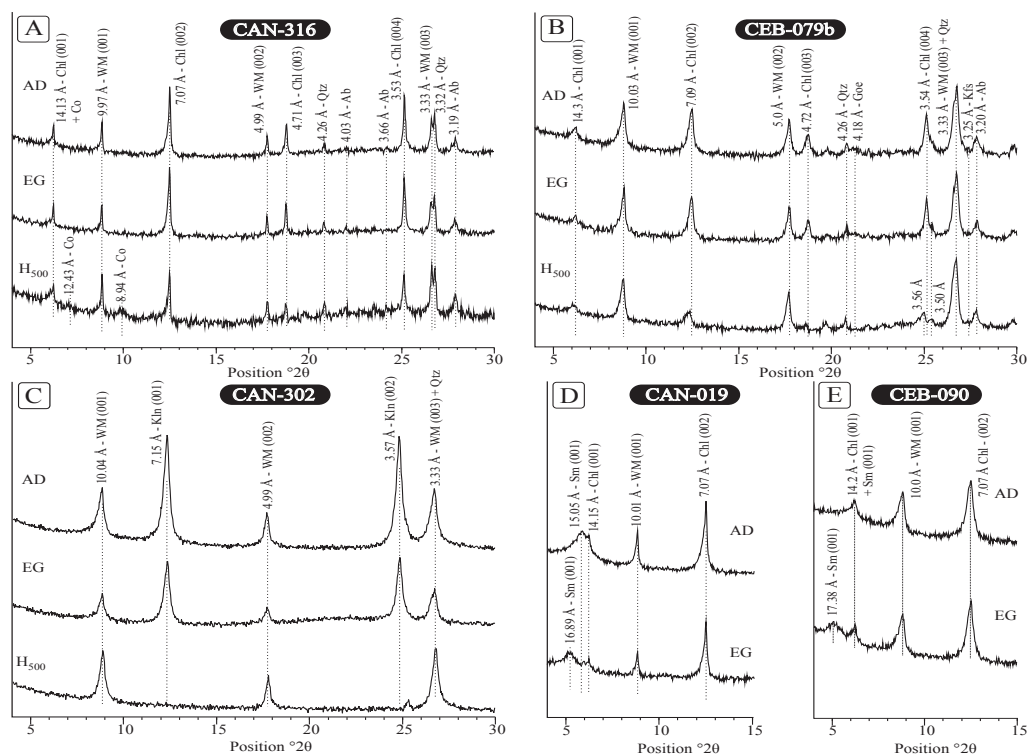


FIG. 5. **a, b.** Representative X-ray diffraction diagrams of clay-size fraction of low-grade metapelites from the quebrada de Cantadero area (**a**, sample CAN-316; note the presence of corrensite at ~ 12.4 and ~ 8.9 Å in the H_{500} diagram) and quebrada de La Cébila area (**b**, sample CEB-079b); **c.** X-ray diagrams of sample CAN-302 from the quebrada de Cantadero area. Note the kaolinite reflections at ~ 7.1 and ~ 3.57 Å in the AD, that disappear in the H_{500} diagram; **d.** Detailed diagram of sample CAN-019 from the quebrada de Cantadero area showing the appearance of a ~ 16.9 Å reflection in the EG diagram due to the presence of small amounts of smectite; **e.** Detailed X-ray diagrams of sample CEB-090 from the quebrada de La Cébila area, showing the presence of an expandable phase (smectite) at ~ 17.4 Å in the EG diagram.

are transitional between types II and III according to Burkhard (1993) and Ferril *et al.* (2004).

4.4. Clay-size fraction mineral assemblages

The mineralogical composition of the <2 μm fraction was determined by X-ray diffraction, with white mica (38–83%, see Table 1) and chlorite (11–44%) as the main phyllosilicate phases, plus quartz, albite (Ab) \pm K-feldspar \pm goethite (Goe) as subordinate phases (Table 2). White mica was identified in all samples ($n=17$) by the presence of the 10.1 Å (001), 5.0 Å (002) and 3.38 Å (003) reflections in AD diagrams, that show no modifications in the EG and H_{500} diagrams (Figs. 5a, b). Chlorite was identified in most of the samples by

the 14.2 Å (001), 7.1 Å (002), 4.74 Å (003) and 3.55 Å (004) reflections in the AD diagrams (Figs. 5a, b), that do not show significant modifications in the EG and H_{500} diagrams. The 4.27 and 3.34 Å reflections were assigned to quartz, and the 3.24 and 3.19 Å reflections were assigned to K-feldspar and albite, respectively.

The appearance of a reflection at ~ 17 Å in the EG diagrams from three of the samples, together with a lower intensity of the 14.2 Å reflection, indicate the presence of minor amounts of expandable phases such as smectite (Sm, 12–24%, Figs. 5d, e).

Weak reflections at ~ 12.4 and ~ 8.8 Å were identified in H_{500} diagram from two samples. This suggests the presence of high-charge corrensite (interstratified chlorite/vermiculite; Co, Fig. 5a).

TABLE 2. CLAY-SIZE FRACTION MINERAL ASSEMBLAGES, KÜBLER INDEX (KI_{CIS}) AND WHITE MICA b PARAMETER FROM LA CÉBILA METAMORPHIC COMPLEX.

	Kübler index (KI _{CIS} , Δ°2θ)		White mica	Mineral assemblage	Presence of S ₂ foliation
Samples	<2 μm-AD	<2 μm-EG	b parameter (Å)	(<2 μm)	
<i>La Cébila area</i>					
CEB-079B	0.35	—	9.015	WM, Chl, Qtz, Kfs, Ab, Goe	S ₂
CEB-088	0.43	0.42	9.019	WM, Chl, Qtz, Ab, Goe	S ₂
CEB-089*	0.40	0.39	9.020	WM, Chl, Qtz, Kfs, Ab	S ₂
CEB-090	0.46	0.44	9.011	WM, Chl, Qtz, Kfs, Ab, Goe, Sm	S ₂
QCE-6008	0.32	0.32	9.018	WM, Chl, Qtz, Ab	S ₂
<i>Eastern Cantadero area</i>					
CAN-020	0.26	0.23	9.007	WM, Chl, Qtz, Ab, Goe, Sm	S ₂
CAN-021	0.39	0.42	9.013	WM, Kln?, Qtz?	S ₂
CAN-025	0.34	0.33	9.019	WM, Chl, Qtz, Kfs, Ab, Sm	S ₂
CAN-302	0.42	0.41	9.004	WM, Kln	S ₂
CAN-305	0.39	0.38	9.010	WM, Chl, Kln?, Qtz, Ab, Goe	S ₂
CAN-307	0.43	0.41	9.008	WM, Chl, Qtz, Kfs, Ab, An, Goe	S ₂ ?
CAN-308*	0.23	0.27	—	WM, Chl, Kln?, Qtz, Ab, Goe, Sm	—
<i>Central-western Cantadero area</i>					
CAN-018	0.18	0.22	9.012	WM, Chl, Qtz, Kfs, Ab, Goe, Sm	—
CAN-019	0.22	0.24	9.017	WM, Chl, Qtz, Kfs, Ab, Goe, Sm	—
CAN-312	0.20	0.20	9.014	WM, Chl, Qtz, Ab, Goe	—
CAN-314	0.31	0.37	9.018	WM, Chl, Qtz, Kfs, Ab, Goe, Co	S ₂
CAN-316*	0.17	0.16	9.017	WM, Chl, Qtz, Ab, An, Co	—

* Fine-grained metapsammites.

Four samples from the quebrada de Cantadero area show strong reflections at ~ 7.1 and ~ 3.57 \AA that disappear or lose intensity in the H_{500} diagrams, which suggests the presence of kaolinite (Kln, 18-58%). In most cases this phase is associated with chlorite, although in some samples it appears as the only phase, with a spacing of ~ 7 \AA (Fig. 5c).

In most of the samples a reflection was identified at ~ 4.2 \AA in AD diagrams, which disappears in the H_{500} diagrams, suggesting the presence of goethite (Fig. 5b). The occurrence of this mineral species is consistent with macroscopic and microscopic observations of significant quantities of Fe-oxides coatings.

4.5. Kübler Index

Kübler indices (KI_{CIS} values) were determined in metapelites and some fine-grained metapsammites. KI

values were measured both in air-dried and ethylene glycol-solvated aggregates and similar KI_{CIS} values were obtained (Fig. 6a).

Two different KI_{CIS} data sets could be distinguished in the quebrada de Cantadero area, broadly corresponding to the eastern and western areas. Those samples showing D_1 (S_1) but not D_2 (S_2) structures exhibit KI_{CIS} values ranging between 0.23 and 0.17 $\Delta^{\circ}2\theta$ (mean value of 0.20 and standard deviation of 0.03; 95%, $n=5$), indicating epizone conditions (Table 2; Fig. 6a). Samples recording D_2 structures (S_2), mainly from the eastern area, show values ranging between 0.43 and 0.26 $\Delta^{\circ}2\theta$ (mean value of 0.36 and standard deviation of 0.06; 95%, $n=7$), characteristic of the late diagenesis–low anchizone transition (Table 2; Fig. 6a). In the quebrada de La Cébila area, where all samples recorded D_2 structures (S_2), similar values KI_{CIS} ranging between 0.46 and 0.32 $\Delta^{\circ}2\theta$ (mean value of 0.39 $\Delta^{\circ}2\theta$ and

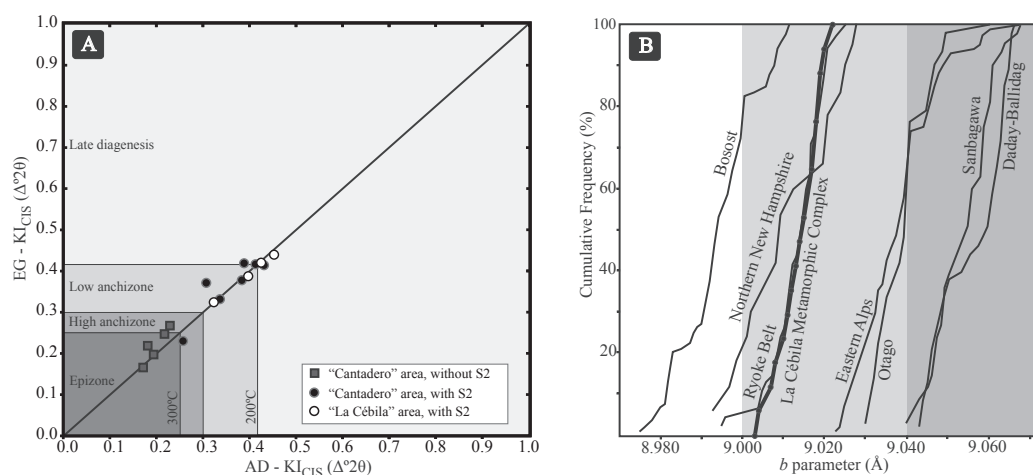


FIG. 6. **a.** Air-dried (AD) KI_{CIS} values plotted against ethylene glycol solvated (EG) values ($n=16$). Most of them are near the 1:1 ratio line; **b.** Cumulative frequency curves of white mica b parameter values of La Cébila Metamorphic Complex ($n=16$) and different facies series extracted from Sassi and Scolari (1974). Note similarities between curves for La Cébila and the Ryoke Belt, Japan.

standard deviation of 0.06; 95%, $n=5$) were recorded (Table 2; Fig. 6a).

4.6. White mica b parameter

The white mica b parameter was measured in most of the samples, and values from 9.004 to 9.022 Å with a mean of 9.014 Å (0.005 Å standard deviation, confidence level of 95% and $n=16$, Table 2) were obtained. According to the classification of Guidotti and Sassi (1986), these values are within the range established for intermediate pressure conditions (9.000–9.040 Å); the minimum value of 9.004 Å would be close to the boundary between intermediate and low pressures. The cumulative frequency curve of the La Cébila Metamorphic Complex (Fig. 6b) is similar to those obtained for sequences with post-depositional histories developed under low-pressure conditions (see Ryoke Belt in Sassi and Scolari, 1974).

5. Discussion: Tectono-thermal history and thermobarometric conditions for the low-grade metamorphism of the La Cébila Metamorphic Complex

Petrographical and mineralogical analyses carried out on the low-grade units of La Cébila Metamorphic Complex show at least two white mica

growing episodes interpreted as the result of two tectono-thermal events: M_1 - D_1 (F_1 - S_1) and M_2 - D_2 (F_2 - S_2). WM_1 and Chl_1 are associated with the main M_1 event while WM_2 and Chl_2 are related to the less developed M_2 event.

The age of intrusion of granitic bodies in the medium- to high-grade metasedimentary sequence (e.g., granites from the Antinaco complex; De los Hoyos *et al.*, 2008), together with the Floian sedimentation age (Verdecchia *et al.*, 2007) suggest a Middle Ordovician maximum age for the M_1 - D_1 event. The discordance between undeformed Ordovician granites and pegmatitic dykes, and the secondary foliation (S_1) in quebrada de La Cébila (Verdecchia, 2009), allow interpreting the magmatism as post-cinematic to D_1 , and the thermal input related with M_1 would not be linked with the intrusion of these igneous bodies.

Epizonal conditions established for some samples in the quebrada de Cantadero area are consistent with petrographical observations pointing to a strong development of a spaced cleavage (S_1), with blastesis of white mica grains larger than ~0.1 mm (Figs. 3h, j). This type of foliation is generally associated with conditions above the high anchizone (cf. Merriman and Peacor, 1999) and is typical of the epizone. Although the S_1 foliation is well developed in all analyzed samples, petrographically inconsis-

tent late-diagenesis to low-anchizone values were obtained within the samples from the quebrada de La Cébila and quebrada de Cantadero areas which also show S_2 foliation (Table 2). Compositional variations established through petrography and XRD analysis (*e.g.*, Kfs content) are insufficient to explain the different development of phyllosilicate phases during a single metamorphic event (M_1), as relationships between the compositional variations and KI_{CIS} values were not observed. Consequently, variations of KI_{CIS} values within the two data sets would not be attributable to compositional variations. Moreover, although the expandable phases identified in the analyzed low-grade rocks could be associated with retrograde diagenesis (*cf.* Nieto *et al.*, 2005), typical sequences affected by this process do not record alterations in the measured KI_{CIS} values (Personal communication, F. Nieto, 2010) and consequently we cannot interpret the inconsistency as a product of retrograde diagenesis. Therefore, high KI_{CIS} values are probably related to (a) the existence of a less-developed white mica population (probably associated with the petrographically identified WM_2 linked to M_2 event) or (b) composite (001) reflections as consequence of the coexistence of WM_1 and WM_2 (associated with the main M_1 and M_2 events, respectively). In either case, values obtained from those samples that were strongly affected by both events (*e.g.*, presence of both D_1 and D_2 structures) are inadequate to estimate the thermal conditions linked to the M_1 - D_1 event. Based on these interpretations, thermal conditions for the M_1 - D_1 event were estimated from the samples that were not significantly affected by the M_2 - D_2 event (see Table 2). The KI_{CIS} values of these samples range between 0.17 and 0.23 $\Delta^\circ 2\theta$, belonging to the epizone field, suggesting temperatures higher than 300°C (*cf.* Merriman and Frey, 1999) but, as is pointed by the absence of biotite neoblasts, lower than 400°C (Spear and Cheney, 1989).

As the WM_1 is the dominant phase, we considered the measured b parameter values as representative of the conditions reached by the sequence during the M_1 event. Moreover, no difference was found between values obtained in samples that record D_2 structures (S_2) and those only showing D_1 structures (S_1), as well as between samples with and without Kfs (Table 2). Values established for the low-grade rocks of La Cébila Metamorphic Complex (9.004-9.022 Å) correspond to the intermediate pressure facies series (9.000-9.040 Å; *cf.* Guidotti and Sassi,

TABLE 3. CHEMICAL COMPOSITION (a.p.f.u.) OF WHITE MICAS (WM_1).

Sample	CEB-90			CAN-21		
Si	3.29	3.23	3.13	3.21	3.17	3.13
Al _{IV}	0.71	0.77	0.87	0.79	0.83	0.87
Al _{VI}	1.68	1.69	1.75	1.71	1.69	1.77
Fe	0.14	0.12	0.12	0.14	0.14	0.09
Mg	0.14	0.14	0.12	0.12	0.13	0.10
Mn	0.00	0.00	0.00	0.01	0.00	0.01
Ti	0.03	0.02	0.03	0.03	0.03	0.03
Σ oct.	1.98	1.98	2.01	2.00	2.01	1.99
K	0.91	0.98	0.96	0.94	0.98	0.94
Na	0.04	0.04	0.02	0.01	0.01	0.08
Ca	0.00	0.00	0.00	0.00	0.00	0.00
Σ int.	0.96	1.02	0.98	0.95	0.98	1.02
Al Tot.	2.38	2.46	2.62	2.50	2.52	2.63
Pressure (Mpa) *	300	200	<100	180	110	<100

Notes: 1. Normalized to 11 oxygens; 2. Fe content calculated with 45% of Fe^{3+} as suggested by Guidotti *et al.* (1994) for ilmenite-bearing samples; 3. *Minimum pressure ranges estimated from phengite geobarometer of Massonne and Szpurka (1997) considering 350°C.

1986), although it is clear that most of the values are below the average established for this field (9.020 Å). Comparison of the results obtained in this work with the cumulative frequency curves published by Sassi and Scolari (1974) for typical low-, medium- and high- pressure metamorphic environments, suggests that the low-grade rocks within La Cébila Metamorphic Complex were metamorphosed at least in the low- to intermediate-pressure transition. EDX analyses of WM_1 (Table 3) show Si contents between 3.13 to 3.29 a.p.f.u. (atom per formula unit) that suggest minimum pressure conditions between <100 and 300 MPa (Massone and Szpurka, 1997) assuming an average temperature of 350°C. The estimated conditions are also supported by the similarity between La Cébila Metamorphic Complex and Ryoke Belt (Japan) white mica b parameters (Fig. 6b), the latter having been interpreted as a classical low-pressure regional metamorphic complex (*cf.* Brown, 1998). Furthermore, pressure and temperature conditions estimated in this work for the M_1 - D_1 event in low-grade rocks from La Cébila Metamorphic Complex are consistent with the conditions established in higher-grade sequences located immediately to the west. The metamorphic zonation in medium- to high-grade metamorphic rocks from this complex showed andalusite-cordierite, sillimanite-K-feldspar,

cordierite-K-feldspar parageneses, interpreted as product of regional low-pressure metamorphism (Verdecchia, 2009).

Consequently, the M_1 - D_1 event could be interpreted as part of an Ordovician regional low-pressure metamorphic event associated with a high thermal gradient. The thermobarometric conditions here estimated for low-grade rocks from La Cébila Metamorphic Complex are similar to those from most of the Ordovician metamorphic complexes belonging to the Argentinian Famatinian foreland area within the Sierras Pampeanas (high-temperature and low-pressure, *e.g.*, sierra de Paganzo, Los Llanos-Chepes-Ulapes, Pringles Complex in sierra de San Luis, sierra de Quilmes; see Fig. 1a; Saal *et al.*, 1996; Pascua, 1998; Dahlquist *et al.*, 2005; Steenken *et al.*, 2006; Delpino *et al.*, 2007; Büttner *et al.*, 2005). In the metamorphic complexes of sierras de San Luis (Pringles Complex) and sierras de Chepes-Ulapes-Los Llanos, main Early Paleozoic metamorphic events were interpreted as consequence of high-strain heating in a compressive context, that would have been subsequent to the back-arc basin extension (*e.g.*, Dahlquist and Galindo, 2004; Dahlquist *et al.*, 2005; Steenken *et al.*, 2006).

The M_2 - D_2 represents a tectono-metamorphic event subsequent and subordinate to the main M_1 - D_1 . It is characterized by a weak compressional episode that develops folds and a weak secondary foliation with similar main stress direction than the D_1 structures. Temperatures of ~ 180 - 270°C estimated from K_{CIS} values ranging between 0.31 and 0.46 $\Delta^\circ 2\theta$ in samples with white mica blastesis associated to S_2 , could be considered as maximum temperatures linked with the M_2 event. In addition, the calcite twins described in quartz-calcite veins from quebrada de La Cébila area (II-III type) suggest a deformation temperature (D_2) of ~ 200 - 300°C .

Temperatures estimated for the M_1 and M_2 events would imply that the small amounts of smectite, corrensite and kaolinite identified in some samples could be related to subsequent retrograde diagenesis (Nieto *et al.*, 2005) given the instability of some of these phases above $\sim 180^\circ\text{C}$.

6. Conclusions

Petrographical analysis of the low-grade metamorphic successions from La Cébila Metamorphic Complex allows establishing at least two with mica growth episodes associated with the development of secondary foliations (S_1 and S_2) and related to two tectono-thermal

events (M_1 - D_1 and M_2 - D_2). Clay minerals analysis, Kübler indices, white mica *b* parameter values and Si contents enable the estimation of temperatures between 300 and 400°C and low-pressure conditions for the M_1 metamorphic event in the low-grade metasedimentary rocks from La Cébila Metamorphic Complex. Temperatures of ~ 180 - 270°C are estimated for the M_2 event. A subsequent retrograde diagenetic episode is recorded, with formation of associated expandable clay phases. The tectono-thermal M_1 - D_1 event recorded in this complex could be linked with the low-pressure metamorphism recorded in others complexes from Sierras Pampeanas where the metamorphic event was associated to an Ordovician high-strain heating stage.

Acknowledgements

We thank the Centro Regional de Investigaciones Científicas y Transferencia Tecnológica (CRILAR) for providing logistic support, and SPECTRAU laboratory (University of Johannesburg), Instituto de Geocronología y Geología Isotópica (INGEIS, Universidad de Buenos Aires) and Facultad de Ciencias Químicas (Universidad Nacional de Córdoba) for given us access to their facilities. Financial support for this paper was provided by Argentine public grants FONCyT PICT-1009 (Fondo para la Investigación Científica y Tecnológica) and CONICET PIP-1940 (Consejo Nacional de Investigaciones Científicas y Técnicas). We are grateful to Drs. F. Nieto, M. Do Campo, R. Pankhurst and F. Colombo for suggestions on several aspects of the manuscript. Dra. Brime and one anonymous reviewer are thanked for their constructive comments that enabled us to improve the manuscript.

References

- Aceñolaza, G.F.; Toselli, A.J. 1976. Consideraciones estratigráficas y tectónicas sobre el Paleozoico Inferior del Noroeste Argentino. *In* Congreso Latinoamericano de Geología, No. 2: 755-764. Caracas.
- Aceñolaza, G.F.; Miller, H.; Toselli, A.J. 2002. Proterozoic-Early Paleozoic evolution in western South America-a discussion. *Tectonophysics* 354 (1-2): 121-137.
- Astini, R.A. 2003. The Ordovician proto-Andean basins. *In* Ordovician fossils of Argentina (Benedetto, J.L.; editor). Secretaría de Ciencia y Tecnología, Universidad Nacional de Córdoba: 1-74.
- Astini, R.A.; Dávila, F.M. 2004. Ordovician back arc foreland and Ocoyic thrust belt development on the western Gondwana margin as a response to Precordillera terrane accretion. *Tectonics* 23: TC4008. DOI:10.1029/2003TC001620.

- Astini, R.A.; Dávila, F.M.; Collo, G.; Martina, F. 2004. La Formación La Aguadita (Ordovícico medio-superior): Su implicancia en la evolución temprana del Famatina y como parte del orógeno oclóyico en el noroeste argentino. *In* Geología de la Provincia de La Rioja, Precámbrico-Paleozoico Inferior (Dahlquist, J.A.; Baldo, E.G.; Alasino P.H.; editors). Asociación Geológica Argentina, Serie D 8: 67-84.
- Bahlburg, H. 1991. The Ordovician back-arc to forelands successor basin in the Argentinian-Chilean Puna: tectono-sedimentary trends and sea-level changes. *International Association of Sedimentologists, Special Publication* 12: 465-484.
- Baldo, E.; Casquet, C.; Pankhurst, R.J.; Galindo, C.; Rapela, C.W.; Fanning, C.M.; Dahlquist, J.; Murra, J. 2006. Neoproterozoic A-type magmatism in the Western Sierras Pampeanas (Argentina): evidence for Rodinia break-up along a proto-Iapetus rift? *Terra Nova* 18: 388-394.
- Brown, M. 1998. Unpairing metamorphic belts: P-T paths and a tectonic model for the Ryoke Belt, Southwest Japan. *Journal of Metamorphic Geology* 16: 3-22.
- Burkhard, M. 1993. Calcite twins, their geometry, appearance and significance as stress-strain markers and indicators of tectonic regime: a review. *Journal of Structural Geology* 15: 351-368.
- Büttner, S.H.; Glodny, J.; Lucassen, F.; Wemmer, K.; Erdmann, S.; Handler, R.; Franz, G. 2005. Ordovician metamorphism and plutonism in the Sierra de Quilmes metamorphic complex: Implications for the tectonic setting of the northern Sierras Pampeanas (NW Argentina). *Lithos* 83: 143-181.
- Büttner, S.H. 2009. The Ordovician Sierras Pampeanas-Puna basin connection: Basement thinning and basin formation in the Proto-Andean back-arc. *Tectonophysics* 3-4: 278-291.
- Chew, D.M.; Schaltegger, U.; Košler, J.; Whitehouse, M.J.; Gutjahr, M.; Spikings, R.A.; Miškovic A. 2007. U-Pb geochronologic evidence for the evolution of the Gondwanan margin of the northcentral Andes. *Geological Society of America Bulletin* 119: 697-711.
- Coira, B.; Koukharsky, M.; Ribeiro Guevara, S.; Cisterna, C.E. 2009. Puna (Argentina) and northern Chile Ordovician basic magmatism: A contribution to the tectonic setting. *Journal of South American Earth Sciences* 27: 24-35.
- Collo, G.; Astini, R.A.; Cardona, A.; Do Campo, M.D.; Cordani, U. 2008. Edad del metamorfismo de las unidades con bajo grado de la región central del Famatina: La impronta del ciclo orogénico oclóyico. *Revista Geológica de Chile* 35 (2): 191-213.
- Dahlquist, J.; Galindo, C. 2004. Geoquímica isotópica de los granitoides de la Sierra de Chepes. Un modelo geotectónico y termal: implicancias para el Orógeno Famatiniano. *Revista de la Asociación Geológica Argentina* 59: 57-69.
- Dahlquist, J.; Rapela, C.; Baldo, E. 2005. Cordierite-bearing S-Type granitoids in the Sierra de Chepes (Sierras Pampeanas): Petrogenetic Implications. *Journal of South American Earth Sciences* 20: 231-251.
- Dahlquist, J.A.; Pankhurst, R.J.; Rapela, C.W.; Casquet, C.; Fanning, C.M.; Alasino, P.; Báez, M.A. 2006. The San Blas Pluton: An example of Carboniferous plutonism in the Sierras Pampeanas, Argentina. *Journal of South American Earth Sciences* 20: 341-350.
- Dahlquist, J.A.; Pankhurst, R.J.; Rapela, C.W.; Galindo, C.; Alasino, P.; Fanning, C.M.; Saavedra, J.; Baldo, E. 2008. New SHRIMP U-Pb data from the Famatina Complex: constraining Early-Mid Ordovician Famatinian magmatism in the Sierras Pampeanas, Argentina. *Geologica Acta* 6: 319-333.
- De los Hoyos, C.R.; Basei, M.A.; Rossi, J.N.; Toselli, A.J. 2008. Four new ID-TIMS U-Pb monazite ages for deformed and undeformed granitoids in the eastern sector of the Velasco range, Sierras Pampeanas, Argentina. *In* South American Symposium on Isotope Geology, No. 6, Extended Abstracts Volume in CD-ROM: 6 p.
- Delpino, S.H.; Bjerg, E.A.; Ferracutti, G.R.; Mogessie, A. 2007. Counterclockwise tectonometamorphic evolution of the Pringles Metamorphic Complex, Sierras Pampeanas of San Luis (Argentina). *Journal of South American Earth Sciences* 23: 147-175.
- Espízua, L.; Caminos, R. 1979. Las rocas metamórficas de la Formación La Cébila, Sierra de Ambato, provincias de Catamarca y La Rioja. *Boletín de la Academia Nacional de Ciencias de Córdoba, Argentina* 53 (1-2): 125-142.
- Ferrill, D.A.; Morris, P.A.; Evans, M.A.; Burkhard, M.; Groshong Jr., R.H.; Onasch, C.M. 2004. Calcite twin morphology: a low-temperature deformation geothermometer. *Journal of Structural Geology* 26: 1521-1529.
- González Bonorino, F. 1951. Una nueva Formación Precámbrica en el Noroeste Argentino. *Comunicación Científica, Museo de La Plata* 5: 4-6.
- Guidotti, C.V.; Sassi, F.P. 1986. Classification and correlation of metamorphic facies series by means of muscovite b_0 data from low grade metapelites. *Neues Jahrbuch für Mineralogie Abhandlungen* 153 (3): 363-380.
- Guidotti, C.V.; Yates, M.G.; Dyar, M.D.; Taylor, M.A. 1994. Petrogenetic implications of Fe³⁺ content of muscovite in pelitic schists. *American Mineralogist* 79: 793-795.
- Grosse, P.; Söllner, F.; Báez, M.; Toselli, A.J.; Rossi, J.N.; De la Rosa, J. 2008. Lower Carboniferous post-orogenic granites in central-eastern Sierra de Velasco, Sierras

- Pampeanas, Argentina: U-Pb monazite geochronology, geochemistry and Sr-Nd isotopes. *International Journal of Earth Sciences*. DOI: 10.1007/s00531-007-0297-5.
- Gutiérrez, P.R.; Barreda, V.D. 2006. Palinología de la Formación El Trampeadero (Carbonífero Superior), La Rioja, Argentina: significado bioestratigráfico. *Ameghiniana* 43 (1): 71-84.
- Kisch, H.J. 1991. Illite crystallinity: recommendations on sample preparation, X-ray diffraction settings and interlaboratory settings. *Journal of Metamorphic Geology* 9: 665-670.
- Kretz, R. 1983. Symbols for rock-forming minerals. *American Mineralogist* 68: 277-279.
- Kübler, B. 1968. Evaluation quantitative du métamorphisme par la cristallinité de l'illite; état des progrès réalisés ces dernières années. *Bulletin du Centre de Recherches de Pau-Société Nationale des Pétales d'Aquitaine (SNPA)* 2: 385-397.
- Lucassen, F.; Becchio, R.; Wilke, H.G.; Thirwall, M.F.; Viramonte, J.; Franz, G.; Wemmer, K. 2000. Proterozoic-Paleozoic development of the basement of the Central Andes (18-26) - a mobile belt of the South American craton. *Journal of South American Earth Sciences* 13: 697-715.
- Masonne, H.J.; Szpurka, Z. 1997. Thermodynamic properties of white micas on the basis of high-pressure experiments in the systems K_2O - MgO - Al_2O_3 - SiO_2 - H_2O and K_2O - FeO - Al_2O_3 - SiO_2 - H_2O . *Lithos* 41: 229-250.
- Merriman, R.J.; Frey, M. 1999. Patterns of very low-grade metamorphism in metapelitic rocks. In *Low-Grade Metamorphism* (Frey, M.; Robinson, D.; editors), Blackwell Science: 61-107.
- Merriman, R.J.; Peacor, D.R. 1999. Very low grade metapelites: Mineralogy, microfabrics and measuring reaction progress. In *Low-Grade Metamorphism* (Frey, M.; Robinson, D.; editors), Blackwell Science: 10-60.
- Moore, D.M.; Reynolds, R.C. 1997. X-Ray diffraction and the identification and analysis of clay minerals. Oxford University Press: 378 p.
- Murra, J.; Baldo, E. 2006. El metamorfismo de las rocas básicas y ultrabásicas de la Sierra de La Huerta-Las Imanas (Sierras Pampeanas, Argentina): caracterización tectonotérmica del margen occidental del orógeno Famatiniano. *Revista Geológica de Chile* 33 (2): 277-298.
- Nieto, F.; Mata, P.M.; Bauluz, B.; Giorgetti, G.; Árkai, P.; Peacor, D.R. 2005. Retrograde diagenesis, a widespread process on a regional scale. *Clay Minerals* 40: 93-104.
- Ogg, G. 2009. Stratigraphic chart. International commission on stratigraphy (ICS), International Union of Geological Sciences (IUGS). <http://www.stratigraphy.org>.
- Otamendi, J.E.; Tibaldi, A.M.; Vujovich, G.I.; Viñao, G.A. 2008. Metamorphic evolution of migmatites from the deep Famatinian arc crust exposed in Sierras Valle Fértil-La Huerta, San Juan, Argentina. *Journal of South American Earth Sciences* 25: 313-335.
- Pankhurst, R.J.; Rapela, C.W. 1998. The Proto-Andean Margin of Gondwana: An Introduction. In *The Proto-Andean Margin of Gondwana* (Pankhurst, R.J.; Rapela, C.W.; editors). Geological Society of London Special Publication 142: 1-9.
- Pankhurst, R.; Rapela, C.; Fanning, C. 2000. Age and origin of coeval TTG, I- and S-type granites in the Famatinian belt of NW Argentina. *Transactions of the Royal Society of Edinburgh, Earth Sciences* 91: 151-168.
- Pascua, I. 1998. Petrología y Geoquímica de la Sierra de Los Llanos, Provincia de La Rioja, República Argentina. Ph.D. Thesis (Unpublished), Universidad de Salamanca: 236 p. España.
- Passchier, C.W.; Trouw, R.A.J. 2005. *Microtectonics*. Springer-Verlag: 289 p.
- Ramos, V.A. 2008. The basement of the Central Andes: the Arequipa and related terranes. *Annual Review of Earth and Planetary Sciences* 36: 289-324.
- Rapela, C.W.; Pankhurst, R.J.; Casquet, C.; Baldo, E.; Saavedra, J.; Galindo, C. 1998. Early evolution of the proto-Andean margin of South America. *Geology* 26: 707-710.
- Rapela, C.W.; Casquet, C.; Baldo, E.G.; Dahlquist, J.; Pankhurst, R.J.; Galindo, C.; Saavedra, J. 2001. Las Orogénesis del Paleozoico inferior en el Margen Proto-Andino de América del Sur, Sierras Pampeanas Argentinas. *Journal of Iberian Geology* 27: 23-41.
- Rapela, C.; Pankhurst, R.; Casquet, C.; Fanning, C.; Baldo, E.; González-Casado, J.; Galindo, C.; Dahlquist, J. 2007. The Río de la Plata craton and the assembly of SW Gondwana. *Earth-Science Reviews* 83: 49-82.
- Saal, A.; Toselli, A.J.; Rossi de Toselli, J.N. 1996. Granitoides y rocas básicas de la Sierra de Paganzo. In *Geología del Sistema de Famatina* (Aceñolaza, F.G.; Miller, H.; Toselli, A.J.; editors), *Münchner Geologische Hefte* A19: 199-209.
- Sassi, F.P. 1972. The petrological and geological significance of the b_0 values of potassic white micas in low-grade metamorphic rocks. An application to the Eastern Alps. *Tschermak's Mineralogische und Petrographische Mitteilungen* 18: 105-113.
- Sassi, F.; Scolari, A. 1974. The b_0 of the potassic white micas as a barometric indicator in low-grade metamorphism of pelitic schist. *Contributions to Mineralogy and Petrology* 45: 143-152.
- Spear, F.S.; Cheney, J.T. 1989. A petrogenetic grid for pelitic schists in the system SiO_2 - Al_2O_3 - FeO - MgO -

- K₂O-H₂O. Contributions to Mineralogy and Petrology 101: 149-164.
- Steenken, A.; Siegesmund, S.; López de Luchi, M.G.; Frei, R.; Wemmer, K. 2006. Neoproterozoic to Early Palaeozoic events in the Sierra de San Luis: implications for the Famatinian geodynamics in the Eastern Sierras Pampeanas (Argentina). *Journal of the Geological Society* 163: 965-982.
- Thomas, W.A.; Astini, R.A. 1996. The Argentine Pre-cordillera: a traveler from the Ouachita embayment of North America Laurentia. *Science* 273: 752-757.
- Toselli, A.J.; Miller, H.; Aceñolaza, F.G.; Rossi, J.N.; Söllner, F. 2007. The Sierra de Velasco (northwestern Argentina) -an example for polyphase magmatism at the margin of Gondwana. *Neues Jahrbuch für Geologie und Paläontologie-Abhandlungen* 246 (3): 325-345.
- Verdecchia, S.O. 2009. Las metamorfitas de baja presión vinculadas al arco magmático famatiniano: las unidades metamórficas de la quebrada de La Cébila y el borde oriental del Velasco. Provincia de La Rioja, Argentina. Ph.D. Thesis (Unpublished), Universidad Nacional de Córdoba: 312 p. Argentina.
- Verdecchia, S.O.; Baldo, E.G. 2010. Geoquímica y procedencia de los metasedimentos ordovícicos del complejo metamórfico La Cébila, Provincia de La Rioja, Argentina. *Revista Mexicana de Ciencias Geológicas* 27 (1): 97-111.
- Verdecchia, S.O.; Baldo, E.G.; Benedetto, J.L.; Borghi, P.A. 2007. The first shelly faunas from metamorphic rocks of the Sierras Pampeanas (La Cébila Formation, Sierra de Ambato, Argentina): age and paleogeographic implications. *Ameghiniana* 44 (2): 493-498.
- Viramonte, J.M.; Becchio, R.; Viramonte, J.G.; Pimentel, M.; Martino, R. 2007. Ordovician igneous and metamorphic units in southeastern Puna: new U-Pb and Sm-Nd data and implications for the evolution of northwestern Argentina. *Journal of South American Earth Sciences* 24: 167-183.
- Warr, L.N.; Rice, A.H.N. 1994. Interlaboratory standardization and calibration of clay mineral crystallinity and crystallite size data. *Journal of Metamorphic Geology* 12: 141-152.
- Zimmermann, U. 2005. Provenance studies of very low to low-grade metasedimentary rocks of the Puncoviscana Complex, northwest Argentina. *In* *Terrane Processes at the margins of Gondwana* (Vaughan, A.P.M.; Leat, P.T.; Pankhurst, R.J.; editors). Special Publication of Geological Society of London 246: 381-416.